MINUTES OF AN ORDINARY MEETING OF THE SOUTHERN MIDLANDS COUNCIL HELD ON MONDAY 15TH DECEMBER 2014 AT THE MUNICIPAL OFFICES, 71 HIGH STREET, OATLANDS COMMENCING AT 10:00 A.M.

INDEX

1.	PRAYERS	4
2.	ATTENDANCE	4
3.	APOLOGIES	4
4.	APP LICATION FOR LEAVE OF ABSENCE	4
5.	MINUTES	5
5.1 5.2	Ordinary Council Minutes Annual General Meeting Minutes	5
5.3	SPECIAL COMMITTEES OF COUNCIL MINUTES	
	3.1 Special Committees of Council - Receipt of Minutes	
	3.2 Special Committees of Council - Endorsement of Recommendations	6
5.4	JOINT AUTHORITIES (ESTABLISHED UNDER DIVISION 4 OF THE LOCAL GOVERNMENT ACT 1993)	
	 4.1 Joint Authorities - Receipt of Minutes	
5.4		
6.	NOTIFICATION OF COUNCIL WORKSHOPS	9
7.	QUESTIONS WITHOUT NOTICE1	0
8.	DECLARATIONS OF PECUNIARY INTEREST1	1
9.	CONSIDERATION OF SUPPLEMENTARY ITEMS TO THE AGENDA1	2
10.	PUBLIC QUESTION TIME (SCHEDULED FOR 12.30 PM)1	3
10.1	PERMISSION TO ADDRESS COUNCIL	4
12.	MOTIONS OF WHICH NOTICE HAS BEEN GIVEN UNDER REGULATION 16 (5) OF LOCAL GOVERNMENT (MEETING PROCEDURES) REGULATIONS 2005	4
PLA	NNING SCHEME1	5
12.1	DEVELOPMENT APPLICATIONS1	5
12	2.1.1 Development Application (DA 2014/123) for proposed Sport Ground Flood Lighting (4 new 23m light poles to replace former light poles) at the Campania Recreation Ground, Reeve Street Campania.	,
12	2.1.2 Development Application (DA 2014/122) for proposed Sport Ground Flood Lighting (4 new 23m light poles to replace former light poles) at the Oatlands Recreation Ground, High Street Oatlands	,
12	2.1.3 Development Application for a proposed Bottle shop - defined as a change of use – Off License/Liquor Outlet and Signage at 59 High St, Oatlands	
12.2	SUBDIVISIONS	

12.3	MUNICIPAL SEAL (PLANNING AUTHORITY)	
	.3.1 Councillor Information: - Municipal Seal Applied Under Delegated Author	
	BDIVISION FINAL PLANS & RELATED DOCUMENTS	
12.4	PLANNING (OTHER)	
12.	.4.1 Council Workshop Outcomes – Southern Midlands Draft Interim Planning Scheme	e 201470
13.	OPERATIONAL MATTERS ARISING (STRATEGIC THEME – INFRASTRUCTU	RE)71
13.1	ROADS	71
13.2	Bridges	71
13.3	WALKWAYS, CYCLE WAYS AND TRAILS	71
13.4	LIGHTING	71
13.5	BUILDINGS	71
13.6	Sewers	
13.7	WATER	
13.8	IRRIGATION	
13.9	DRAINAGE	
13.10		
13.11		
13.12	OFFICER REPORTS – WORKS & TECHNICAL SERVICES (ENGINEERING)	72
14.	OPERATIONAL MATTERS ARISING (STRATEGIC THEME – GROWTH)	73
14.1	Residential	73
14.2	Tourism	73
14.3	BUSINESS	73
14.4	INDUSTRY	73
14.5	INTEGRATION	73
15	OPERATIONAL MATTERS ARISING (STRATEGIC THEME -LANDSCAPES)	73
15	OI ERATIONAL MATTERS ARISING (STRATEGIC THEME –LANDSCATES)	····· / J
15.1		
15.1	HRITAGE	74
15.1	HRITAGE	74 74
15.1 <i>15.</i> 15.2	HRITAGE	74 74 75
15.1 <i>15.</i> 15.2	HRITAGE .1.1 Heritage Project Officer's Report NATURAL .2.1 Landcare Unit & Climate Change – General Report CULTURAL	
15.1 15.2 15.2	HRITAGE 1.1 Heritage Project Officer's Report NATURAL 2.1 Landcare Unit & Climate Change – General Report CULTURAL REGULATORY (OTHER THAN PLANNING AUTHORITY AGENDA ITEMS)	
15.1 <i>15.</i> 2 <i>15.</i> 2 <i>15.</i> 3	HRITAGE .1.1 Heritage Project Officer's Report NATURAL .2.1 Landcare Unit & Climate Change – General Report CULTURAL	
15.1 <i>15.2</i> <i>15.3</i> 15.4 15.5	HRITAGE 1.1 Heritage Project Officer's Report NATURAL 2.1 Landcare Unit & Climate Change – General Report CULTURAL REGULATORY (OTHER THAN PLANNING AUTHORITY AGENDA ITEMS)	74 74 75 75 75 77 77 77
15.1 15.2 15.3 15.3 15.4 15.5 16	HRITAGE 1.1 Heritage Project Officer's Report NATURAL 2.1 Landcare Unit & Climate Change – General Report CULTURAL REGULATORY (OTHER THAN PLANNING AUTHORITY AGENDA ITEMS) CLIMATE CHANGE OPERATIONAL MATTERS ARISING LIFESTYLE	
15.1 15.2 15.3 15.4 15.5 16 16.1	HRITAGE 1.1 Heritage Project Officer's Report NATURAL 2.1 Landcare Unit & Climate Change – General Report CULTURAL REGULATORY (OTHER THAN PLANNING AUTHORITY AGENDA ITEMS) CLIMATE CHANGE OPERATIONAL MATTERS ARISING LIFESTYLE COMMUNITY HEALTH AND WELLBEING.	
15.1 15.2 15.3 15.3 15.4 15.5 16	HRITAGE 1.1 Heritage Project Officer's Report NATURAL 2.1 Landcare Unit & Climate Change – General Report CULTURAL REGULATORY (OTHER THAN PLANNING AUTHORITY AGENDA ITEMS) CLIMATE CHANGE OPERATIONAL MATTERS ARISING LIFESTYLE	
15.1 15.2 15.3 15.4 15.5 16 16.1 16.2	HRITAGE 1.1 Heritage Project Officer's Report NATURAL 2.1 Landcare Unit & Climate Change – General Report CULTURAL REGULATORY (OTHER THAN PLANNING AUTHORITY AGENDA ITEMS) CLIMATE CHANGE OPERATIONAL MATTERS ARISING LIFESTYLE COMMUNITY HEALTH AND WELLBEING YOUTH	
15.1 15.2 15.3 15.4 15.5 16 16.1 16.2 16.3	HRITAGE 1.1 Heritage Project Officer's Report NATURAL 2.1 Landcare Unit & Climate Change – General Report CULTURAL REGULATORY (OTHER THAN PLANNING AUTHORITY AGENDA ITEMS) CLIMATE CHANGE OPERATIONAL MATTERS ARISING LIFESTYLE COMMUNITY HEALTH AND WELLBEING YOUTH SENIORS	
15.1 15.2 15.3 15.3 15.4 15.5 16 16.1 16.2 16.3 16.4	HRITAGE 1.1 Heritage Project Officer's Report	74 74 75 75 77 77 77 77 77 77 77 77 77 77 77
15.1 15.2 15.3 15.3 15.4 15.5 16 16.1 16.2 16.3 16.4 16.5	HRITAGE 1.1 Heritage Project Officer's Report	
15.1 15.2 15.3 15.4 15.5 16 16.1 16.2 16.3 16.4 16.5 16.6	HRITAGE	74 74 75 75 77 77 77 77 77 77 77 77 77 77 77
15.1 15.2 15.3 15.4 15.5 16 16.1 16.2 16.3 16.4 16.5 16.6 16.7	HRITAGE	74 74 75 75 75 77 77 77 77 77 77 77 77 77 77
15.1 15.2 15.3 15.4 15.5 16 16.1 16.2 16.3 16.4 16.5 16.6 16.7 16.8 16.9	HRITAGE	74 74 75 75 75 77 77 77 77 77 77 77 77 77 77
15.1 15.2 15.3 15.4 15.5 16 16.1 16.2 16.3 16.4 16.5 16.6 16.7 16.8 16.9	HRITAGE	74 74 75 75 75 77 77 77 77 77 77 77 77 77 77
15.1 15.2 15.3 15.4 15.5 16 16.1 16.2 16.3 16.4 16.5 16.6 16.7 16.8 16.9 <i>16</i> .10	HRITAGE	74 74 75 75 75 77 77 77 77 77 77 77 77 77 77
15.1 15.2 15.3 15.4 15.5 16 16.1 16.2 16.3 16.4 16.5 16.6 16.7 16.8 16.9 16.10 17	HRITAGE .1.1 Heritage Project Officer's Report NATURAL .2.1 Landcare Unit & Climate Change – General Report CULTURAL REGULATORY (OTHER THAN PLANNING AUTHORITY AGENDA ITEMS) CLIMATE CHANGE OPERATIONAL MATTERS ARISING LIFESTYLE COMMUNITY HEALTH AND WELLBEING YOUTH SENIORS CHILDREN AND FAMILIES VOLUNTEERS ACCESS PUBLIC HEALTH Recreation ANIMALS 9.1 Animal Control Report EDUCATION OPERATIONAL MATTERS ARISING (STRATEGIC THEME – COMMUNITY)	74 74 75 75 75 77 77 77 77 77 77 77 77 77 77
15.1 15.2 15.3 15.4 15.5 16 16.1 16.2 16.3 16.4 16.5 16.6 16.7 16.8 16.9 <i>16</i> .10	HRITAGE 1.1 Heritage Project Officer's Report NATURAL 2.1 Landcare Unit & Climate Change – General Report CULTURAL REGULATORY (OTHER THAN PLANNING AUTHORITY AGENDA ITEMS) CLIMATE CHANGE OPERATIONAL MATTERS ARISING LIFESTYLE COMMUNITY HEALTH AND WELLBEING YOUTH SENIORS CHILDREN AND FAMILIES VOLUNTEERS ACCESS PUBLIC HEALTH RECREATION ANIMALS 9.1 Animal Control Report EDUCATION OPERATIONAL MATTERS ARISING (STRATEGIC THEME – COMMUNITY) RETENTION	
15.1 15.2 15.3 15.4 15.5 16 16.1 16.2 16.3 16.4 16.5 16.6 16.7 16.8 16.9 <i>16</i> .10 17 17.1	HRITAGE .1.1 Heritage Project Officer's Report NATURAL .2.1 Landcare Unit & Climate Change – General Report CULTURAL REGULATORY (OTHER THAN PLANNING AUTHORITY AGENDA ITEMS) CLIMATE CHANGE OPERATIONAL MATTERS ARISING LIFESTYLE COMMUNITY HEALTH AND WELLBEING YOUTH SENIORS CHILDREN AND FAMILIES VOLUNTEERS ACCESS PUBLIC HEALTH Recreation ANIMALS 9.1 Animal Control Report EDUCATION OPERATIONAL MATTERS ARISING (STRATEGIC THEME – COMMUNITY)	74 74 75 75 75 77 77 77 77 77 77 77 77 77 77

18. OPERATIONAL MATTERS ARISING (STRATEGIC THEME – ORGANISATION)	82
18.1 IMPROVEMENT	82
18.2 SUSTAINABILITY	
18.2.1 Unreasonable Complainant Conduct Policy	83
18.3 FINANCES	
18.3.1 Monthly Financial Statement (November 2014)	87
19. INFORMATION BULLETINS	99
20. MUNICIPAL SEAL	100
21. CONSIDERATION OF SUPPLEMENTARY ITEMS TO THE AGENDA	100
21.1 TASMANIAN PLANNING COMMISSION (DEPARTMENT OF JUSTICE) – RESPONSE TO APPLICATION	
SUBMITTED UNDER <i>RIGHT TO INFORMATION ACT 2009</i>	100
21.2 LOCAL GOVERNMENT ASSOCIATION OF TASMANIA – ELECTED MEMBERS PROFESSIONAL DEVELOPMENT WEEKEND.	101
13.12 OFFICER REPORTS – WORKS & TECHNICAL SERVICES (ENGINEERING)	
13.12.1 Manager - Works & Technical Services Report	
23. CLOSURE 1.40 P.M.	103

ENCLOSED

Council Meeting Minutes & Special Committees of Council Minutes General Information Bulletin Enclosures

Item 12.4.1 Minutes – Councillor Workshop 9 November 2014

Item 18.2.1 Draft Version 1_Unreasonable Complainant Conduct Policy and Managing Unreasonable Compliant Conduct Practice Manual 2nd Edition, NSW Ombudsman (on behalf of all Ombudsman's Offices across Australia)

MINUTES OF AN ORDINARY MEETING OF THE SOUTHERN MIDLANDS COUNCIL HELD ON MONDAY 15TH DECEMBER 2014 AT THE MUNICIPAL OFFICES, 71 HIGH STREET, OATLANDS COMMENCING AT 10:00 A.M.

OPEN COUNCIL MINUTES

1. PRAYERS

Mr Bo Pennicott conducted Prayers.

2. ATTENDANCE

Mayor A E Bisdee OAM, Clr A R Bantick, Clr E Batt, Clr B Campbell, Clr D F Fish and Clr A O Green.

In Attendance: Mr T Kirkwood (General Manager), Mr A Benson (Manager Community and Corporate Development), Mr D Cundall (Planning Officer) and Mrs K Brazendale (Executive Assistant).

3. APOLOGIES

Deputy Mayor M Jones OAM.

C/14/12/004/19905 DECISION

Moved by Clr D F Fish, seconded by Clr A R Bantick

THAT the apology for Deputy Mayor M Jones OAM be received and leave of absence granted. **CARRIED**

Vote For	Councillor	Vote Against
	Mayor A E Bisdee OAM	
\checkmark	Clr A R Bantick	
\checkmark	Clr E Batt	
\checkmark	Clr B Campbell	
	Clr D F Fish	
\checkmark	Clr A O Green	

4. APP LICATION FOR LEAVE OF ABSENCE

Nil.

5. MINUTES

5.1 ORDINARY COUNCIL MINUTES

The Minutes of the previous meeting of Council held on the 26th November 2014, as circulated, are submitted for confirmation.

C/14/12/005/19906 DECISION

Moved by Clr A O Green, seconded by Clr D F Fish

THAT the minutes of the previous meeting of Council held on the 26th November 2014, as circulated, be confirmed.

CARRIED

Vote For	Councillor	Vote Against
	Mayor A E Bisdee OAM	
\checkmark	Clr A R Bantick	
	Clr E Batt	
	Clr B Campbell	
\checkmark	Clr D F Fish	
	Clr A O Green	

5.2 ANNUAL GENERAL MEETING MINUTES

The Minutes of the Annual General Meeting of Council held on the 15th December 2015, as circulated, are submitted for confirmation.

C/14/12/005/19907 DECISION

Moved by Clr A O Green, seconded by Clr E Batt

THAT the minutes of the Annual General Meeting of Council held on the 15th December 2015, as circulated, be confirmed noting that additional detail (as discussed) is to be inserted in the Decision recorded for Item 7.1 'Combined Planning Authority – Waddamana to Risdon Vale Electricity Transmission Line. **CARRIED**

Vote For	Councillor	Vote Against
\checkmark	Mayor A E Bisdee OAM	
	Clr A R Bantick	
	Clr E Batt	
\checkmark	Clr B Campbell	
	Clr D F Fish	
\checkmark	Clr A O Green	

5.3 SPECIAL COMMITTEES OF COUNCIL MINUTES

5.3.1 Special Committees of Council - Receipt of Minutes

The Minutes of the following Special Committee of Council, as circulated, are submitted for receipt:

• Nil

5.3.2 Special Committees of Council - Endorsement of Recommendations

The recommendations contained within the minutes of the following Special Committee of Council are submitted for endorsement.

• Nil

5.4 JOINT AUTHORITIES (ESTABLISHED UNDER DIVISION 4 OF THE LOCAL GOVERNMENT ACT 1993)

5.4.1 Joint Authorities - Receipt of Minutes

The Minutes of the following Joint Authority Meetings, as circulated, are submitted for receipt:

- Southern Tasmanian Councils Authority Nil
- Southern Waste Strategy Authority Nil

Note: Issues which require further consideration and decision by Council will be included as a separate Agenda Item, noting that Council's representative on the Joint Authority may provide additional comment in relation to any issue, or respond to any question.

RECOMMENDATION

THAT the minutes of the above Joint Authority meetings be received.

DECISION

DECISION NOT REQUIRED

5.4.2 Joint Authorities - Receipt of Reports (Annual and Quarterly)

Section 36A of the Local Government Act 1993 provides the following;

36A. Annual reports of authorities

(1) A single authority or joint authority must submit an annual report to the single authority council or participating councils.

(2) The annual report of a single authority or joint authority is to include –

(a) a statement of its activities during the preceding financial year; and
(b) a statement of its performance in relation to the goals and objectives set for the preceding financial year; and
(c) the financial statements for the preceding financial year; and
(d) a copy of the audit opinion for the preceding financial year; and
(e) any other information it considers appropriate or necessary to inform the single authority council or participating councils of its performance and progress during the financial year.

Section 36B of the Local Government Act 1993 provides the following;

36B. Quarterly reports of authorities

(1) A single authority or joint authority must submit to the single authority council or participating councils a report as soon as practicable after the end of March, June, September and December in each year.

(2) The quarterly report of the single authority or joint authority is to include –

(a) a statement of its general performance; and

(b) a statement of its financial performance.

Reports prepared by the following Joint Authorities, as circulated, are submitted for receipt:

- Southern Tasmanian Councils Authority Nil
- Southern Waste Strategy Authority Nil

RECOMMENDATION

THAT the reports received from the Joint Authorities be received.

DECISION NOT REQUIRED

6. NOTIFICATION OF COUNCIL WORKSHOPS

In accordance with the requirements of the *Local Government (Meeting Procedures) Regulations 2005*, the Agenda is to include details of any Council workshop held since the last meeting.

One workshop has been held since the previous Council meeting.

1. A Workshop was held at the Council Chambers, Kempton on 9th December 2014, commencing at 1.00 p.m.

Attendance: Mayor A E Bisdee OAM, Clrs A R Bantick, E Batt, B Campbell, D F Fish and A O Green.

Apologies: Deputy Mayor M Jones OAM.

Also in Attendance: General Manager (T F Kirkwood) and Manager – Development & Environmental Services (D Mackey).

The purpose of this Workshop was to consider the 'exposure draft' of the Tasmanian Planning Commission's report to the Minister for Planning detailing amendments to the Draft Southern Midlands Planning Scheme 2014 that the Commission recommends that the Minister requires Council to make before it is declared.

The outcomes of the Workshop are detailed in a separate report included with this Agenda.

The Workshop concluded at 3.10 p.m.

RECOMMENDATION

THAT the information be received, noting the outcomes of the Workshop are detailed in a separate report.

C/14/12/009/19908 DECISION

Moved by Clr D F Fish, seconded by Clr B Campbell

THAT the information be received, noting the outcomes of the Workshop are detailed in a separate report. **CARRIED**

Vote For	Councillor	Vote Against
\checkmark	Mayor A E Bisdee OAM	
\checkmark	Clr A R Bantick	
	Clr E Batt	
\checkmark	Clr B Campbell	
\checkmark	Clr D F Fish	
	Clr A O Green	

7. QUESTIONS WITHOUT NOTICE

An opportunity is provided for Councillors to ask questions relating to Council business, previous Agenda items or issues of a general nature.

Comments / Update will be provided in relation to the following:

- 1. Parattah township provision of reticulated water supply investigated a number of years ago and determined not to be feasible.
- 2. IPWEA Magazine LED Lighting (information noted)
- **3.** Community Hall(s) & involvement of volunteers discussion re: council requirements and processes.
- 4. Lake Dulverton Midlands Water Scheme water delivery point

RESOLVED THAT the Arts Advisory Committee be requested to consider the design / development of an 'art feature' incorporating the water delivery point infrastructure. (Lake Dulverton and Callington Park Management Committee to be consulted accordingly).

- 5. Joint Venture concept development of model to deliver common services any progress? Meeting scheduled for 16th December 2014 to progress discussions with interested Councils. Report on outcomes to be provided.
- 6. Sub-regional Group of Councils (i.e. Brighton, Central Highlands, Derwent Valley and Southern Midlands) questioned to need to consider re-convening such a group to discuss sub-regional issues (e.g. land use planning matters).
- 7. Southern Midlands Council Code of Conduct Panel Mr Val Smith has been provided with all necessary background information (and documentation) and has verbally accepted Council's nomination as Chair of the Panel awaiting written confirmation.
- **8.** Council Road Maps being prepared for review. It is evident that multiple maps will be required to enable easy reference.

8. DECLARATIONS OF PECUNIARY INTEREST

In accordance with the requirements of Part 2 Regulation 8 of the *Local Government* (*Meeting Procedures*) Regulations 2005, the chairman of a meeting is to request Councillors to indicate whether they have, or are likely to have, a pecuniary interest in any item on the Agenda.

Accordingly, Councillors are requested to advise of a pecuniary interest they may have in respect to any matter on the agenda, or any supplementary item to the agenda, which Council has resolved to deal with, in accordance with Part 2 Regulation 8 (6) of the *Local Government (Meeting Procedures) Regulations 2005*.

Nil.

9. CONSIDERATION OF SUPPLEMENTARY ITEMS TO THE AGENDA

In accordance with the requirements of Part 2 Regulation 8 (6) of the *Local Government* (*Meeting Procedures*) Regulations 2005, the Council, by absolute majority may decide at an ordinary meeting to deal with a matter that is not on the agenda if the general manager has reported -

- (a) the reason it was not possible to include the matter on the agenda; and
- (b) that the matter is urgent; and
- (c) that advice has been provided under section 65 of the Act.

The General Manager reported that the following items need to be included on the Agenda. The matters are urgent, and the necessary advice is provided where applicable:-

- Tasmanian Planning Commission (Department of Justice) decision in relation to Application submitted under *Right to Information Act 2009* (Item 21.1)
- Local Government Association of Tasmania Elected Members Professional Development Weekend (Item 21.2)

RECOMMENDATION

THAT the Council resolve by absolute majority to deal with any supplementary items not appearing on the agenda, as reported by the General Manager in accordance with the provisions of the *Local Government (Meeting Procedures) Regulations 2005.*

C/14/12/012/19909 DECISION

Moved by Clr B Campbell, seconded by Clr A R Bantick

THAT the Council resolve by absolute majority to deal with the above listed supplementary item not appearing on the agenda, as reported by the General Manager in accordance with the provisions of the *Local Government (Meeting Procedures) Regulations 2005.*

CARRIED.

Vote For	Councillor	Vote Against
\checkmark	Mayor A E Bisdee OAM	
	Clr A R Bantick	
\checkmark	Clr E Batt	
	Clr B Campbell	
\checkmark	Clr D F Fish	
	Clr A O Green	

10. PUBLIC QUESTION TIME (SCHEDULED FOR 12.30 PM)

In accordance with the requirements of Part 2 Regulation 8 of the *Local Government* (*Meeting Procedures*) Regulations 2005, the agenda is to make provision for public question time.

In particular, Regulation 31 of the Local Government (Meeting Procedures) Regulations 2005 states:

- (1) Members of the public may give written notice to the General Manager 7 days before an ordinary meeting of Council of a question to be asked at the meeting.
- (2) The chairperson may
 - (a) address questions on notice submitted by members of the public; and
 - (b) invite any member of the public present at an ordinary meeting to ask questions relating to the activities of the Council.
- (3) The chairperson at an ordinary meeting of a council must ensure that, if required, at least 15 minutes of that meeting is made available for questions by members of the public.
- (4) A question by any member of the public under this regulation and an answer to that question are not to be debated.
- (5) The chairperson may
 - (a) refuse to accept a question; or
 - (b) require a question to be put on notice and in writing to be answered at a later meeting.
- (6) If the chairperson refuses to accept a question, the chairperson is to give reasons for doing so.

Councillors are advised that, at the time of issuing the Agenda, no Questions on Notice had been received from members of the Public.

Mayor A E Bisdee OAM advised the meeting that no formal questions on notice had been received for the meeting.

10.1 PERMISSION TO ADDRESS COUNCIL

Permission has been granted for the following person(s) to address Council:

Approx. 12.00 noon General Manager Transport Infrastructure (Shane Gregory) Department of State Growth will attend the meeting to detail proposed works to be undertaken on the Midlands Highway.

11. MOTIONS OF WHICH NOTICE HAS BEEN GIVEN UNDER REGULATION 16 (5) OF THE LOCAL GOVERNMENT (MEETING PROCEDURES) REGULATIONS 2005

Nil.

12. COUNCIL ACTING AS A PLANNING AUTHORITY PURSUANT TO THE LAND USE PLANNING AND APPROVALS ACT 1993 AND COUNCIL'S STATUTORY LAND USE PLANNING SCHEME

Session of Council sitting as a Planning Authority pursuant to the Land Use Planning and Approvals Act 1993 and Council's statutory land use planning schemes.

12.1 DEVELOPMENT APPLICATIONS

12.1.1 Development Application (DA 2014/123) for proposed Sport Ground Flood Lighting (4 new 23m light poles to replace former light poles) at the Campania Recreation Ground, Reeve Street Campania.

File Ref:	<i>T5892562 REEVE</i>
AUTHOR	PLANNING OFFICER (D CUNDALL)
DATE	8 TH DECEMBER 2014

ATTACHMENTS Development Application Plans and Drawings

PROPOSAL

The Southern Midlands Council, as the Applicant and the Landowner, has submitted a Development Application for new flood lighting at the Campania Recreation Ground (Certificate of Titles 216031/1 and 212488/8).

The proposed development is four (4) 23m high flood lights to replace the flood lights surrounding the Recreation Ground oval.

The Development Application states that the flood lights will allow for night games and training on the Recreation Ground oval over the winter months.

The land is zoned Village Zone under the *Southern Midlands Planning Scheme 1998* ("the Scheme"). The development is defined as 'Miscellaneous' development of an existing land use (a Public Park).

The Development Application was advertised for the statutory 14 day time period under the *Land Use Planning and Approvals Act 1993* ("the Act"). No Representations or comment were received.

This report will assess the proposal against the relevant provisions of the Act and the Planning Scheme. The Application is recommended for approval subject to conditions and advice.

THE SITE

Map 1 below shows the land zoning and location of the Recreation Ground. Map 2 below is an aerial photo that shows the property boundary and the adjoining properties and locations of adjoining land use and development.

The land fronts Reeve Street and is adjoined by smaller residential lots on the corner of Reeve Street and Hall Street and surrounded by a large undeveloped village lot. This undeveloped lot currently has an active permit for an 82 lot subdivision.



Map 1_The land, coloured orange, is the Village Zone. The land is highlighted by a blue border.



Map 2_Aerial view of the subject land. THE APPLICATION

The Applicant submitted a site plan, a photograph of a 23m high flood light (substantially the same as that proposed), and a written assessment and explanation of the development.

There is sufficient information within these documents for Council Officers to make a recommendation to the Planning Authority for a Planning Permit.

Development and Environmental Services Officers have also conducted a site visit, discussed the proposal with an electrical engineer, discussed similar development with other Council's and held discussions with the Applicant.

FINAL LIGHTING DESIGN PLAN

Prior to construction of the light poles the contractor will need to prepare a final lighting design plan to map the light coverage of the oval. The plan must also minimise light spillage into the adjoining residential land.

If the contractor cannot minimise light spillage, to an acceptable level, then the height of the light poles may need to be extended. It is estimated that the height may then be between 23m and 28m.

An extension in the height would ensure the lights can be further tilted downwards (to a steeper angle) to project light directly onto the oval. Downwards facing lights are a better method of controlling and concentrating light into a specific point. Diagram 1 and Diagram 2 below demonstrate the benefits of a steeper angle.

Should the poles need to be extended to 28m then any Permit issued should acknowledge the possibility of an increase in height and confirm this is still substantially in accordance with the submitted Development Application. This type of advice would ordinarily be contained in the covering letter that accompanies a planning permit.

It is also acknowledged that the Campania Recreation Ground is used as an emergency meeting point for helicopter landings. It is the responsibility of the developer to contact the Civil Aviation Safety Authority to ascertain any necessary approvals for tall structures prior to their installation. Advice to this effect should be included on any permit issued.




Diagram 1_ the diagram demonstrates a light pole projecting at an angle of less than 45 degrees. This projects lighting over a much greater distance.

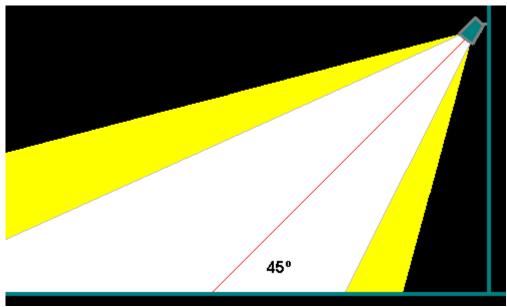


Diagram 2_this diagram demonstrates a light angled at 45 degrees concentrating light into a particular area.

USE/DEVELOPMENT DEFINITION

Under Schedule 3 'Use or Development Category Definitions' of the Planning Scheme, the proposed development is defined as 'Miscellaneous' use/development:

Miscellaneous

means the use or development of any land which conforms neither specifically nor in substance with a category listed elsewhere in this Schedule.

Use Development/Status under the Planning Scheme

Under the Scheme, 'Miscellaneous' use/development is a discretionary use/development in the *Village Zone* and invokes Clause 11.5. Subsequently the use/development:

I. May be granted a Planning Permit by Council, with or without conditions, provided it complies with all relevant development standards and does not, by virtue of an other provision of this Scheme, invoke Clause 11.6 (prohibited use or development);

or

II. May be refused a Planning Permit by Council

A discretionary use or development must be advertised under Section 57 of the Land Use Planning and Approvals act 1993.

PUBLIC NOTIFICATION AND REPRESENTATIONS

The application was advertised on the 14th November 2014 for fourteen (14) days and did not receive any comment or representation.

ASSESSMENT - THE SOUTHERN MIDLANDS PLANNING SCHEME 1998

Development Standards of the Village Zone

In accordance with Part 3.3 of the Scheme, buildings shall not exceed 8m in height and should maintain a setback of 1.5m from the side and rear boundaries and a 4.5m setback from the front boundary (road alignment). The proposed flood lights at 23m high will require further assessment and a variation to the height standard.

Where Council has considered the standards specified in Part 3.3.3 of the Village Zone then Council may allow for a variation of the height standard.

Council shall consider the following standards in Part 3.3.3:

- the effect on the residential amenity of neighbouring lots;
- the existing setbacks on neighbouring lots;
- the shape, size, contours or slope of the subject land, or of adjoining land;
- the adjoining land uses and/or zoning;
- the existing natural features or qualities of the location; and
- *if it is satisfied that such a relaxation*

The Intent of the Village Zone is to:

- give priority to maintaining Kempton, Bagdad, Campania, Colebrook, Tunbridge, Parattah and Tunnack as local settlements;
- allow for a broad range of uses within the settlements provided they do not adversely affect the amenity of the settlement, nor place undue burden on the Council to provide infrastructure services; and

• encourage, where possible, the centralisation of future commercial and business development in positions close to existing facilities.

The proposed lights, meet the intent of the Village Zone. The lights further improve the land for community purposes with a minor and manageable impact on adjoining land use/development.

Overshadowing

The two (2) lights on the eastern boundary may cast a minor shadow on the vacant village zoned land. This is, however, considered a minor impact on the adjoining land given the narrow width of the shadow and the existing use rights of the Recreation Ground.

Also, given the adjoining land is yet to be developed any future land use/development can consider the location of the lights and factor this into the location and design of new buildings.

The other lights will shadow the recreation ground and road reserve.

Lighting

The Applicant, states that the consultant electrical engineer will design the lighting to conform with the Australian Standard for lighting in sports grounds at a semi-professional level and the Performance Criteria for external lighting in the Draft Interim Planning Scheme (scheme not yet declared).

There is also an Australian Standard for outdoor public lighting 'The Australian Standard for the Control of the obtrusive effects of outdoor lighting (AS/NZS 4282-1997). This Standard was prepared by the Standards Australia Committee to be used Australia wide to mitigate and control the impact of outdoor lighting.

The Standard recognises that with any outdoor lighting it will rarely be possible to contain all light within the boundaries of the property on which the lighting system is installed. Some light will inevitably be spilled outside the property boundaries, either directly or by reflection. The determination of when the spill light becomes obtrusive to others is difficult since both physiological and psychological effects are involved.

It is generally the role of Local government to control the obtrusive effects of outdoor lighting through the development approvals process, and in resolving neighbourhood disputes involving residents who experience discomfort or annoyance from nearby outdoor lighting installations.

Some local government authorities have applied restrictions on the frequency of use and hours of operation of outdoor lighting, and on the levels of light spilled beyond the boundaries of the subject site. The objective of this Standard is to provide a common basis for assessment of the likely effects of developments that involve the provision of outdoor lighting. However, it should be noted that the potentially obtrusive effects of the lighting will normally be only one of a number of environmental considerations that will need to be addressed. Compliance with this Standard, i.e. with the recommended limits for the various light technical parameters, will therefore not usually be the sole basis for the approval of particular development proposals.

The proposed lights, will invariably lead to some light spillage into adjoining property and the lights will be visible from other private property and public vantage points in the township.

Council must therefore be satisfied that the amount of spillage, and the visibility of the lighting, is not considered at the detriment of the local area. In consideration of this matter and the Australian Standards, Council Officers recommend approval of the lights for the following reasons:

- The lights will be used for training in the evening, on average one night per week, during the winter months only.
- The occasional night game during the winter months (currently only 4 games per year)
- The Applicant has stated the flood lights will not be operating after 9pm but has since written to the Planning Authority requesting some discretion over the operating times to allow for the occasional extension of operating times with prior written approval from the General Manager.
- The lights can be isolated to light only parts of the ground, i.e. isolated to light only one half of the ground during training
- The lux levels of the lights can be altered
- The lights can be further baffled should they cause any nuisance
- The contractor will need to prepare a lighting plan prior to installation to ensure effective lighting of the oval and to minimise the impact on adjoining properties. This should be approved by the Council's Manager of Development and Environmental Services prior to the lights being installed.
- The Electrical Engineer may also need to increase the height of the lights to reduce direct light spill into the adjoining properties. This should only be a slight increase in the height.

Council should also consider the objectives of the Planning Scheme, specifically:

- make efficient and effective utilisation of infrastructure and services; and
- to ensure the safety and health of residents through the appropriate, adequate and equitable provision of facilities and services and
- to minimise the potential environmental and land use conflicts between different land use activities; and
- to provide sufficient land and facilities for the recreational and open space needs of residents and visitors

CONCLUSION

This report has assessed a proposal to build four (4) new flood lights at the Campania Recreation Ground.

The lights are considered Miscellaneous development of an existing land use in the Village Zone.

No representations or comment were received during the statutory advertising of the Development Application.

The Development Application has met the relevant standards of the Planning Scheme for development of an existing land use and in meeting the objectives of the Planning Scheme.

To ensure minimal light spillage (direct light and glare) on the adjoining properties the developer must submit a final light design plan to demonstrate measures to mitigate impact on nearby sensitive land use/development.

It is recommended the Application is approved and a Permit issued with conditions and advice.

RECOMMENDATION

THAT, in accordance with the provisions of the *Southern Midlands Planning Scheme 1998* and section 57 of the *Land Use Planning & Approvals Act 1993*, Council approve the application for Sport Ground Flood Lighting (4 new 23m light poles to replace former light poles) on land described as the Campania Recreation Ground, Reeve Street Oatlands and that a permit be issued with the following conditions:

CONDITIONS

General

1) The use or development must be carried out substantially in accordance with the application for planning approval, the endorsed drawings and with the conditions of this permit and must not be altered or extended without the further written approval of Council.

Amenity

2) The external surface of the light pole must be a non-reflective coating (galvanised steel is acceptable).

Lighting Plan

3) The developer must submit a final lighting design plan, prepared by a suitably qualified and experienced person for approval by the Manager of Development of Environmental Services. The plan is to ensure the final light installation will not unreasonably impact the amenity of nearby land.

Hours of Operation

4) The flood lighting must not operate after 9.30pm unless the operator is given written approval by the General Manager at least one (1) month prior to the event.

Construction Amenity

5) The development must only be carried out between the following hours unless otherwise approved by the Council's Manager of Development and Environmental Services:

Monday to Friday	7:00 a.m. to 6:00 p.m.
Saturday	8:00 a.m. to 6:00 p.m.
Sunday and State-wide public holidays	10:00 a.m. to 6:00 p.m.

- 6) All works associated with the development of the land shall be carried out in such a manner so as not to unreasonably cause injury to, or prejudice or affect the amenity, function and safety of any adjoining or adjacent land, and of any person therein or in the vicinity thereof, by reason of:
 - a. Emission of noise, artificial light, vibration, odour, fumes, smoke, vapour, steam, ash, dust, waste water, waste products, grit or otherwise.
 - b. The transportation of materials, goods and commodities to and from the land.
 - c. Obstruction of any public footway or highway.
 - d. Unsightly appearance of any building, works or materials.
 - e. Any accumulation of vegetation, building debris or other unwanted material must be disposed of by removal from the site in an approved manner. No burning of such materials on site will be permitted unless approved in writing by the Council's Manager of Development and Environmental Services.
- 7) The developer must make good and/or clean any footpath, road surface or other element damaged or soiled by the development to the satisfaction of the Council's Manger of Works and Technical Services.

The following advice applies to this permit:

A. This Planning Permit is in addition to a Building Permit. Construction and site works must not commence until a Building Permit has been issued in accordance with the *Building Act 2000*.

B. It is the responsibility of the developer to contact the State Emergency Services and the Civil Aviation Safety Authority ascertain any further approvals regarding the height of the poles and the use of the land for emergency helicopter landings.

C/14/12/024/19910 DECISION

Moved by Clr A O Green, seconded by Clr D F Fish

THAT, in accordance with the provisions of the *Southern Midlands Planning Scheme* 1998 and section 57 of the *Land Use Planning & Approvals Act 1993*, Council approve the application for Sport Ground Flood Lighting (4 new 23m light poles to replace former light poles) on land described as the Campania Recreation Ground, Reeve Street Oatlands and that a permit be issued with the following conditions:

CONDITIONS

General

1) The use or development must be carried out substantially in accordance with the application for planning approval, the endorsed drawings and with the conditions of this permit and must not be altered or extended without the further written approval of Council.

Amenity

2) The external surface of the light pole must be a non-reflective coating (galvanised steel is acceptable).

Lighting Plan

3) The developer must submit a final lighting design plan, prepared by a suitably qualified and experienced person for approval by the Manager of Development of Environmental Services. The plan is to ensure the final light installation will not unreasonably impact the amenity of nearby land.

Hours of Operation

4) The flood lighting must not operate after 9.30pm unless the operator is given written approval by the General Manager at least one (1) month prior to the event.

Construction Amenity

5) The development must only be carried out between the following hours unless otherwise approved by the Council's Manager of Development and Environmental Services:

Monday to Friday

7:00 a.m. to 6:00 p.m.

Saturday	8:00 a.m. to 6:00 p.m.
Sunday and State-wide public holidays	10:00 a.m. to 6:00 p.m.

- 6) All works associated with the development of the land shall be carried out in such a manner so as not to unreasonably cause injury to, or prejudice or affect the amenity, function and safety of any adjoining or adjacent land, and of any person therein or in the vicinity thereof, by reason of:
 - a. Emission of noise, artificial light, vibration, odour, fumes, smoke, vapour, steam, ash, dust, waste water, waste products, grit or otherwise.
 - b. The transportation of materials, goods and commodities to and from the land.
 - c. Obstruction of any public footway or highway.
 - d. Unsightly appearance of any building, works or materials.
 - e. Any accumulation of vegetation, building debris or other unwanted material must be disposed of by removal from the site in an approved manner. No burning of such materials on site will be permitted unless approved in writing by the Council's Manager of Development and Environmental Services.
- 7) The developer must make good and/or clean any footpath, road surface or other element damaged or soiled by the development to the satisfaction of the Council's Manger of Works and Technical Services.

The following advice applies to this permit:

- A. This Planning Permit is in addition to a Building Permit. Construction and site works must not commence until a Building Permit has been issued in accordance with the *Building Act 2000*.
- B. It is the responsibility of the developer to contact the State Emergency Services and the Civil Aviation Safety Authority ascertain any further approvals regarding the height of the poles and the use of the land for emergency helicopter landings.

CARRIED

Vote For	Councillor	Vote Against
\checkmark	Mayor A E Bisdee OAM	
\checkmark	Clr A R Bantick	
\checkmark	Clr E Batt	
	Clr B Campbell	
\checkmark	Clr D F Fish	
	Clr A O Green	



Application No: 2014/123
Discretionary-D.cunde
5892562

Use this form to apply for planning approval in accordance with section 57 and 58 of the Land Use Planning and Approvals Act 1993 (the Act).

Application for Planning Approval – Use and Development for Commercial, Industrial, Agricultural and other Development Tick ✓ if there has been a pre-application meeting with a Council officer: No: 1 Yes: Officer's name Damian Mackey Date 4th November 2014 Applicant, Owner & Contact Details: Provide details of the Applicant and Owner of the land. (Please print) Applicant: Southern Midlands Council Address: PO Box 21, Phone No: 03 62593011 Oatlands, Tasmania 7120 Fax: No: 03 62545014 Email: abenson@southernmidlands.tas.gov.au Mobile: No: 0429 852 730 Owner: As above Address: Phone No: Fax: No: Present use of land/buildings: Provide details of the land, including street address, title details and the existing use Address: Campania Recreation Ground Volume: 216031 30 Reeve Street Campania 7026 Folio: 1 Existing Use Recreation Ground Description of Proposed Development: For commercial and industrial proposals please include details of the activities proposed to be carried out on the site. Use Community Use, Village Zone Please use definitions in planning scheme Schedule 3 Development: Replace the existing recreation/sports ground flood lighting. The existing timber poles have been condemned. The existing poles will be replaced with a new flood lighting design to accommodate a semiprofessional competition lighting standard Tick ✓ if proposed developed is to be staged: Yes 🔲 NO V Provide an estimate of the completed value of the proposed development works, including the value of all site works and any labour contributions by the Applicant or the Owner.

Est. value: \$170,000 Karneton	Write 'Nil' if no works are proposed, e.g. change of use
1 0 NOV 2014	
Received.	
File No:	
Marth.	

Weekdays am to pm Saturday am to pm Saturday am to pm Saturday am to pm Sunday am to pm Sunday am to pm Sunday am to	Business Details: (i	if applicable)			10-11-1-1-1-1-1-1-1-1-1-1-1-1-1-1-1-1-1	-	(1 11)
Weekdays am to pm Saturday am to pm Saturday am to pm Sunday am to pm Sunday am to pm Sunday am to pm Employees: ////////////////////////////////////	Existing hours:			New Proposed Hours			
Sunday am to pm Sunday am to pm Employees:	Weekdays	am to	pm	Weekdays	am	to	pm
Employees: NA How many people are at present employed at the site? NA How many people will be employed implementation of development? NA Does the proposal provide for access for disable people? NA yes no ////////////////////////////////////	Saturday	am to	pm	Saturday	am	to	pm
How many people are at present employed at the site? NA How many people will be employed implementation of development? NA Does the proposal provide for access for disable people? NA Description of Existing Municipal Services and / or Proposed New Municipal Services required: (if applicable): NA NA Pescription of Existing Municipal Services and / or Proposed New Municipal Services required: (if applicable) NII Please attach further details are Pescription of Existing Municipal Services and / or Proposed New Municipal Services required: (if applicable) NII Please attach further details are Pescription of Existing Municipal Services and / or Proposed New Municipal Services required: (if applicable) NII Please attach further details are Pescription of Existing Municipal Services and / or Proposed New Municipal Services required: (if applicable) NII Please attach further details are Provided details:	Sunday	am to	pm	Sunday	am	to	pm
How many people will be employed implementation of development? NA Does the proposal provide for access for disable people? NA Yes no	Employees:						200 20
Does the proposal provide for access for disable people? NA Yes no ✓tick If so, identify on plans If so, identify on plans NA Approximate number of commercial vehicles servicing the site at present: NA Approximate number of commercial vehicles servicing the site in the future: NA Approximate number of commercial vehicles servicing the site in the future: NA Detail proposed machinery and or waste products applicable including any MA Pressent: Quantity:	low many people are	e at present emple	oyed at the site?	NA			
If so, identify on plans Commercial Traffic: Approximate number of commercial vehicles servicing the site at present: NA Approximate number of commercial vehicles servicing the site in the future: NA Detail proposed machinery and or waste products applicable including any MA Pressions to air and water: (if applicable): NA Type: Quantity:	low many people wil	I be employed im	plementation of de	evelopment? NA			
Commercial Traffic: NA Approximate number of commercial vehicles servicing the site at present: NA Detail proposed machinery and or waste products applicable including any missions to air and water: (if applicable): NA Operation of air and water: (if applicable): NA Type: Quantity:	Does the proposal pro	ovide for access f	or disable people?	NA yes	no 🗆	√ tick	
Approximate number of commercial vehicles servicing the site at present: NA Approximate number of commercial vehicles servicing the site in the future: NA Detail proposed machinery and or waste products applicable including any emissions to air and water: (if applicable): NA Type: Quantity: Please attach further details see Description of Existing Municipal Services and / or Proposed New Municipal Services required: (if applicable): NII Please tick/ or answer other s the access already constructed? v/yes or no Provided details: dow many existing car spaces currently provide ? Nii ido change Nii the structures external building MATERIAL TYPES and colours: Colour Colour Prese lain ew structures external building MATERIAL TYPES and colours: Colour Souther Midlands Council Yes of Type Colour Operation of a) access road (Colour				If so, identify on p	lans		
Approximate number of commercial vehicles servicing the site in the future: NA Detail proposed machinery and or waste products applicable including any ministions to air and water: (if applicable): NA Type: Quantity: Please attach further details see the services and / or Proposed New Municipal Services required: (if applicable) Nil Please attach further details see the access already constructed? Vyes: If a point of the services are proposed? Nil Nil It is site or building listed on the Tasmanian Heritage Register? If so, please attach a Works Applicable. Secribe all new structures external building MATERIAL TYPES and colours: Four new lighting poles approx	Commercial Traffic:						
Detail proposed machinery and or waste products applicable including any missions to air and water: (if applicable): //A Mype: Quantity: Please attach further details see Description of Existing Municipal Services and / or Proposed New Municipal Services required: (if applicable) //il Please tick or answer other If the access already constructed? Vyes: Nil Please tick or answer other It is a please of a space currently provide? No Provided details: It is alte or building listed on the Tasmanian Heritage Register? Is this site or building listed on the Tasmanian Heritage Register? If so, please attach a Works Application provide a copy of the Works Exemption which ever is applicable. It so please attach allows tructures external building MATERIAL TYPES and colours: Foor new lighting poles approx23m in height and galvanised finish. The existing poles will be removed Walls Type Colour Colour N Boundary fences, walls etc Colour No Sutherm Miclands Council Yearding Southerm Miclands Council	Approximate number	of commercial ve	hicles servicing th	e site at present: NA			
Important of air and water: (if applicable): N/A Type: Quantity: Please attach further details see Description of Existing Municipal Services and / or Proposed New Municipal Services required: (if applicable): N/I Please tick* or answer other s the access already constructed? √yes Provided details: How many existing car spaces currently provide? N/I s this site or building listed on the Tasmanian Heritage Register? Is this site or building listed on the Tasmanian Heritage Register? Is this site or building listed on the Tasmanian Heritage Register? Is this site or building listed on the Tasmanian Heritage Register? Is this site or building listed on the Tasmanian Heritage Register? Is this site or building listed on the Tasmanian Heritage Register? Is this site or building poles approx23m in height and galvanised finish. The existing poles will be removed Walls Type Colour Oclour I) Boundary fences, walls etc Colour I) Darking area (s) South Em Miclands Counclii	Approximate number	of commercial ve	hicles servicing th	e site in the future: NA	4	_	
Please attach further details see Description of Existing Municipal Services and / or Proposed New Municipal Services required: (if applicable) N// Please tack or answer other s the access already constructed? v/yes or no Provided details: dow many existing car spaces currently provide? How many new car spaces are proposed? N// s this site or building listed on the Tasmanian Heritage Register? Is this site or building listed on the Tasmanian Heritage Register? Is this site or building listed on the Tasmanian Heritage Register? Is this site or building listed on the Tasmanian Heritage Register? Is this site or building listed on the Tasmanian Heritage Register? Is this site or building listed on the Tasmanian Heritage Register? Is cour new lighting poles approx23m in height and galvanised finish. The existing poles will be removed Walls Type Colour Colour D Boundary fences, walls etc Colour D Boundary fences,				oplicable including any			
Description of Existing Municipal Services and / or Proposed New Municipal Services required: (if applicable) Nil Please tick or answer other s the access already constructed? √yes or □ no Provided details: tow many existing car spaces currently provide ? How many new car spaces are proposed? Nil s this site or building listed on the Tasmanian Heritage Register? If so, please attach a Works Application provide a copy of the Vorks Exemption which ever is applicable. Describe all new structures external building MATERIAL TYPES and colours: Four new lighting poles approx23m in height and galvanised finish. The existing poles will be removed Walls Type Colour Dender Golour Describe all new structures external building to the Colour Describe all new structures external building and the colour of the Structures Describe all new structures external building to the colour Describe all new struct	Гуре:			Quantity:			
Description of Existing Municipal Services and / or Proposed New Municipal Services required: (if applicable) Nil Please tick or answer other s the access already constructed? √yes or □ no Provided details: tow many existing car spaces currently provide ? How many new car spaces are proposed? Nil s this site or building listed on the Tasmanian Heritage Register? If so, please attach a Works Application provide a copy of the Vorks Exemption which ever is applicable. Describe all new structures external building MATERIAL TYPES and colours: Four new lighting poles approx23m in height and galvanised finish. The existing poles will be removed Walls Type Colour Dender Golour Describe all new structures external building to the Colour Describe all new structures external building and the colour of the Structures Describe all new structures external building to the colour Describe all new struct						****	
Services required: (if applicable) Nil Please tick or answer other s the access already constructed? √yes or □ no Provided details: tow many existing car spaces currently provide ? How many new car spaces are proposed? Nil to change Nil s this site or building listed on the Tasmanian Heritage Register? If so, please attach a Works Application provide a copy of the Works Exemptio which ever is applicable. Please tick □ Yes or □ No Prescribe all new structures external building MATERIAL TYPES and colours: Four new lighting poles approx23m in height and galvanised finish. The existing poles will be removed Walls Type Colour Describe all access road Describe and access road Desc		the second second				PI	ease attach further details separat
s the access already constructed? √yes or □ no Provided details:			rvices and / or P	roposed New Municipal			
Provided details:	Please tick ✓ or answe	rother					
Provided details:	s the access already	v constructed?	√ves o	r 🗆 no			
How many existing car spaces currently provide ? How many new car spaces are proposed? Nil Nil Is this site or building listed on the Tasmanian Heritage Register? Iease tick I Yes or No Is this structures external building MATERIAL TYPES and colours: Is this applicable. Is this poles approx23m in height and galvanised finish. The existing poles will be removed Walls Type Colour Is Boundary fences, walls etc Is sufficient of a laccess road Is parking area (s) Souther Micliands Council							
Nil s this site or building listed on the Tasmanian Heritage Register? lease tick Yes or No Describe all new structures external building MATERIAL TYPES and colours: Four new lighting poles approx23m in height and galvanised finish. The existing poles will be removed Walls Type Oclour Colour b) Boundary fences, walls etc Colour b) parking area (s) Southern Micliands Council							
s this site or building listed on the Tasmanian Heritage Register? If so, please attach a Works Application provide a copy of the Works Exemption which ever is applicable. blease tick Yes or No bescribe all new structures external building MATERIAL TYPES and colours: If so, please attach a Works Application provide a copy of the Works Exemption which ever is applicable. bescribe all new structures external building MATERIAL TYPES and colours: If so, please attach a Works Application provide a copy of the Works Exemption which ever is applicable. bescribe all new structures external building MATERIAL TYPES and colours: If so, please attach a Works Application provide a copy of the Works Exemption which ever is applicable. bescribe all new structures external building MATERIAL TYPES and colours: If so, please attach a Works Application provide a copy of the Works Exemption which ever is applicable. bescribe all new structures external building MATERIAL TYPES and colours: If so, please attach a Works Exemption which ever is applicable. bescribe all new structures external building MATERIAL TYPES and colours: If so, please attach a top of the Works Exemption which ever is applicable. bescribe all new structures external building MATERIAL TYPES and colours: Colour bescribe all new structures external building MATERIAL TYPES and colours: Colour bescribe all new structures external building finish. The existing poles will be removed Colour besc	tow many existing ca	ir spaces currenti	y provide ?	How many new car sp	aces are	proposed	
provide a copy of the Works Exemption which ever is applicable. Describe all new structures external building MATERIAL TYPES and colours: Four new lighting poles approx23m in height and galvanised finish. The existing poles will be removed Walls Type Ocolour Colour Boundary fences, walls etc Colour V Surfacing of a) access road Describe all new Structures external building MATERIAL TYPES and colours:	Vo change			Nil			
Four new lighting poles approx23m in height and galvanised finish. The existing poles will be removed Walls Type Olour Colour Noof Type Oburdary fences, walls etc Colour Norfacing of a) access road Oparking area (s) Southern Micliands Council Kemprice				ge Register?	provide which e	a copy of t ver is appli	he Works Exemption,
Four new lighting poles approx23m in height and galvanised finish. The existing poles will be removed Walls Type Olour Colour Noof Type Oburdary fences, walls etc Colour Norfacing of a) access road Oparking area (s) Southern Micliands Council Kemprice	Describe all new stru	uctures external	building MATER	IAL TYPES and colours	:		THE REAL PROPERTY
Walls Type Colour) Roof Type Colour i) Boundary fences, walls etc Colour i) Surfacing of a) access road Colour i) parking area (s) Southern Micliands Councili Kommen Kommen							
) Roof Type Colour i) Boundary fences, walls etc Colour c) Surfacing of a) access road) parking area (s) Southern Micliands Council Kommich							
i) Boundary fences, walls etc /) Surfacing of a) access road) parking area (s) Southern Midlands Council Kommen							
) Surfacing of a) access road) parking area (s) Southern Micliands Council Kernsten							
) parking area (s) Southern Midlands Council Kommen	,			Colour			** *** *** ** ** **
Southern Midlands Council Kommen	 Surfacing of a) act 	cess road		• • • • • • • • • • • • • • • • • • • •	•••••		
Komsten) parking area (s)						** ** * *** *** *** *
Kemptern	Southern Mid	lands Council					
1 0 NOV 2014							
101/04/2017	1.0 10	W 2616					
Received.	 Loss contractor 	14 2014					

Personal Information Protection Statement

The personal information that Council is collecting from you is deemed personal information for the purposes of the Personal Information Protection Act 2004. The intended recipients of personal information collected by Southern Midlands Council may be:

- · Officers within Southern Midlands Council;
- · Data service providers engaged by Council from time to time;
- · Any other agent/contractor of Southern Midlands Council;

The supply of the information by you is voluntary. If you cannot provide or do not wish to provide the information sought, Southern Midlands Council may be unable to process your application or request.

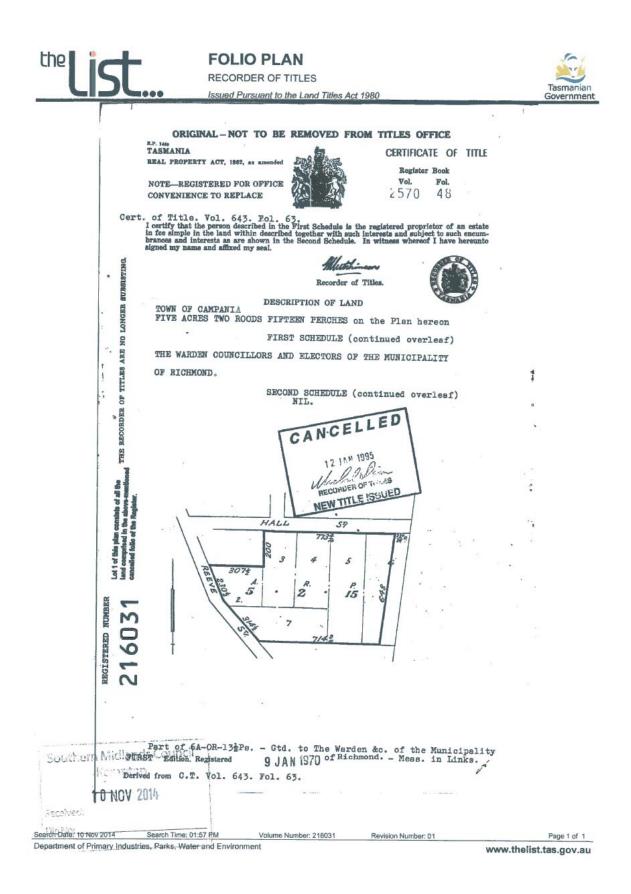
Council is collecting this personal information from you for the purposes of managing, assessing, advising upon and determining the relevant application, or other Council related matters.

You may make application for access or amendment to your personal information held by Council.

Enquiries concerning this matter can be addressed to the Freedom of Information Officer, Southern Midlands Council, PO Box 21 Oatlands 7120 or Phone (03) 6254 5000.

Appli	cant's / Owners Declaration	APPLICANT
accomp	reby apply for a planning permit to carry out the use and/or develop anying plans. I/we declare that the information contained in the for and documents attached to this application ("Documents"),	oment described in this application and the m is correct. By providing Council with the
l:		
1.	warrant to Council I own all copyright in the Documents or am a l right to grant the following authority;	icensee of the copyright owner with the
2.	authorise Council to copy the Documents, attach copies to Agence release copies to the public upon request; and	das for any relevant Council meetings and
3.	acknowledge Council is relying on my warranty and authorisation suffered by it if my warranty and/or authority is incorrect.	
S	igned (Applicant)	Bas
A	ndrew Benson, Deputy General Manager, Southern Midlands Counci	1 025
D	lated this 10 th November 2014	

Owner's Declaration	OWNER
I/we hereby give my/our permission for the lodgment of the	this application.
Signed (Owner/s)	Signed (Owner/s)
Numerica (Plana Paris)	
Name/s (Please Print)	Name/s (Please Print)
Dated: day of 2	Dated: day of 2
and the second	
Southern Midlands Council	
Kemutoa	
10 NOV 2014	





10th November 2014

Damian Mackey Manager Development & Environmental Services Southern Midlands Council 85 main Street KEMPTON TAS 7030

Dear Damian

DEVELOPMENT APPLICATION CAMPANIA RECREATION GROUND FLOOD LIGHTING

This letter is providing supporting information to the Development Application for the Proposed Flood Lighting of the Campania Recreation Ground.

This project consists of the erection of four 23m light poles at the Campania Recreation Ground. This has been brought about the condemning of some of the existing timber poles on the site. These existing timbers poles are approximately 13m in height, there are also some other steel poles that facilitate a lighting function for the ground. Council has resolved to remove the existing poles and replace them with four new light poles that will comply with the Australia Standard for lighting sports grounds, at a semiprofessional lighting level of 200 lux for games and 100 lux for training.

It is anticipated that the football club will train on the ground using the lights on average of one night per week during the lead up to the football season as well as during the season. It is also anticipated that the cricket club may wish to use the ground for a night game four times a year and the football club may wish to use the ground four times a year for night games.

As part of the tender pack for the design and construction of the new flood lighting, it is a requirement for the tenderers to detail the manner in which their design minimizes lighting spill to adjoining properties through modern light engineering design principles

Southern Midlands Council Kennston File No: ____

10 NOV 2014 Address all correspondence to: The General Manager, PO Box 21, Oatlands, Tasmania 7120 Oatlands Office: 71 High Street, Oatlands Phone (03) 6254 5000 Fax (03) 6254 5014 Kempton Office: 85 Main Street, Kempton Phone (03) 6259 3011 Fax (03) 6259 1327 Email Address: mail@southernmidlands.tas.gov.au ABN 68 653 459 589

30

I refer to the "Draft Interim Southern Midlands Planning Scheme" which is not currently in force; however it is my desire that these standards are the benchmark for our Flood Lighting Project. As such I have instructed our Consulting Electrical Engineering team to develop the tender package using the Performance Criteria detailed below

18.3.3 External Lighting

Objective

To ensure that external lighting does not have unreasonable impact on residential amenity on land within the Residential Zone

Performance Criteria 2

Flood lighting of sport and recreation facilities within 200m of a Residential Zone must satisfy all of the following;

- (a) Be necessary for sport and recreation use
- (b) Not operate after 9.00pm unless spill light does not unreasonably impact residential amenity of nearby land.

Whilst I did not complete the "business hours" section in the Planning Application, I confirm that in accordance with the abovementioned Scheme requirements, the flood lighting will not be operating after 9.00pm of an evening.

I have included an image of the light pole at the Pontville Recreation Ground which will provide an indication of the pole size. Indeed a visit to the Pontville Recreation Ground will provide you with a realistic understanding of what will be the end product that we envisage for the Campania Recreation Ground project.

Please contact me if you require any further information.

Regards

Andrew Benson Deputy General Manager

Encl Development Application Image of the height of the Flood Lighting at Pontville Site Plan Title

uthern Midlands Council Kommon

10 NOV 20法





12.1.2 Development Application (DA 2014/122) for proposed Sport Ground Flood Lighting (4 new 23m light poles to replace former light poles) at the Oatlands Recreation Ground, High Street Oatlands.

File Ref: T5842776 *HIGH*

AUTHOR	PLANNING OFFICER (D CUNDALL)
DATE	8 TH DECEMBER 2014

ATTACHMENTS Development Application Plans and Drawings

PROPOSAL

The Southern Midlands Council, as the Applicant and the landowner, has submitted a Development Application for new flood lighting at the Oatlands Recreation Ground (Certificate of Title 126116/1).

The proposed development is four (4) 23m high flood lights to replace the flood lights surrounding the Recreation Ground oval. Most of the existing flood lights have been recently removed due to safety reasons.

The Development Application states that the flood lights will allow for night games and training on the Recreation Ground oval over the winter months.

The land is zoned Community Use Zone under the *Southern Midlands Planning Scheme 1998* ("the Scheme") and is within the Historic Precinct Special Area. The development is defined as 'Miscellaneous' development of an existing land use (a Public Park).

The Development Application was advertised for the statutory 14 day time period under the *Land Use Planning and Approvals Act 1993* ("the Act"). No Representations or comment were received. The Council conducted public consultation and door-knocking adjoining owners to the Recreation Ground leading up-to the lodgement of the Development Application.

This report will assess the proposal against the relevant provisions of the Act and the Planning Scheme. The Application is recommended for approval subject to conditions and advice.

THE SITE

Map 1 below shows the land zoning and location of the Recreation Ground. Map 2 below is an aerial photo that shows the property boundary and the adjoining properties and locations of existing dwellings, vegetation and development.

The land fronts High Street and is adjoined by smaller residential lots on Stanley Street, a small Commercial Zoned lot fronting High Street, a large undeveloped residential lot fronting Marlborough Street, and Commercial Zoned land on the southern boundary.



Map 1_The land, coloured yellow, is the Community Use Zone. The black dashed line is the boundary of the Historic Precinct Special Area. The Recreation Ground is highlighted with a blue border.



Map 2_Aerial view of the subject land. Property is highlighted with a blue border.

THE APPLICATION

The Applicant submitted a site plan, a photograph of a 23m high flood light (substantially the same as that proposed), and a written assessment and explanation of the development.

There is sufficient information within these documents for Council Officers to make a recommendation to the Planning Authority for a Planning Permit.

Development and Environmental Services Officers have also conducted a site visit, discussed the proposal with an electrical engineer, discussed similar development with other Council's and held discussions with the Applicant.

FINAL LIGHTING DESIGN PLAN

Prior to construction of the light poles the contractor will need to prepare a final lighting design plan to map the light coverage of the oval. The plan must also minimise light spillage into the adjoining residential land.

If the contractor cannot minimise light spillage, to an acceptable level, then the height of the light poles may need to be extended. It is estimated that the height may then be between 23m and 28m.

An extension in the height would ensure the lights can be further tilted downwards (to a steeper angle) to project light directly onto the oval. Downwards facing lights are a better method of controlling and concentrating light into a specific point. Diagram 1 and Diagram 2 below to demonstrate the benefits of a steeper angle.

Should the poles need to be extended to 28m then any Permit issued should acknowledge the possibility of an increase in height and confirm this is still substantially in accordance with the submitted Development Application. This type of advice would ordinarily be contained in the covering letter that accompanies a planning permit.

It is also acknowledged that the Oatlands Recreation Ground is also used as an emergency meeting point for helicopter landings. It is the responsibility of the developer to contact the Civil Aviation Safety Authority to ascertain any necessary approvals for tall structures prior to their installation. Advice to this effect should be included on any permit issued.




Diagram 1_ the diagram demonstrates a light pole projecting at an angle of less than 45 degrees. This projects lighting over a much greater distance.

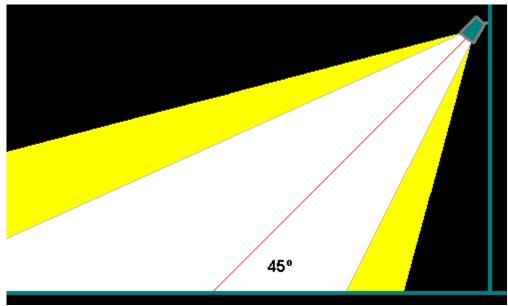


Diagram 2_this diagram demonstrates a light angled at 45 degrees concentrating light into a particular area.

USE/DEVELOPMENT DEFINITION

Under Schedule 3 'Use or Development Category Definitions' of the Planning Scheme, the proposed development is defined as 'Miscellaneous' use/development:

Miscellaneous

means the use or development of any land which conforms neither specifically nor in substance with a category listed elsewhere in this Schedule.

Use Development/Status under the Planning Scheme

Under the Scheme, 'Miscellaneous' use/development is a discretionary use/development in the *Community Use Zone* and invokes Clause 11.5. Subsequently the use/development:

III. May be granted a Planning Permit by Council, with or without conditions, provided it complies with all relevant development standards and does not, by virtue of an other provision of this Scheme, invoke Clause 11.6 (prohibited use or development);

or

IV. May be refused a Planning Permit by Council

A discretionary use or development must be advertised under Section 57 of the Land Use Planning and Approvals act 1993.

PUBLIC NOTIFICATION AND REPRESENTATIONS

The application was advertised on the 14th November 2014 for fourteen (14) days and did not receive any comment or representation.

ASSESSMENT - THE SOUTHERN MIDLANDS PLANNING SCHEME 1998

Development Standards of the Community Use Zone

In accordance with Part 7.4 of the Scheme, buildings shall not exceed 8m in height and should maintain a setback of 1.5m from the side and rear boundaries and a 4m setback from the front boundary (road alignment). The proposed flood lights are 23m high and 2m from the boundary at the closest point. The 23m height of the lights will require further assessment and a variation to the height standard.

Where Council is satisfied that the variation would not conflict with the intent of the Zone and has considered the standards specified in Part 7.4.2 of the Community Use Zone then Council may allow for a variation of the height standard.

Council shall consider the following standards in Part 7.4.2:

- *the particular shape, contours or slope of the subject land, or of adjoining land;*
- the need to protect existing natural features or qualities of the locality;
- the adjoining land uses and/or zoning;
- *the existing setback in the vicinity;*
- relevant professional advice on environmental hazards;
- all other provisions of this Scheme.

The Intent of the Community Use Zone is to:

- give priority to land being used for community purposes such as schools, community centres, creches, churches, sports fields, playgrounds and the like;
- ensure that such areas are protected from inappropriate development that would impact on the use and development of the facilities;
- ensure that the facilities have minimal impact of the amenity and use of neighbouring properties; and
- identify areas that may be required for community use in the future.
- Council should consider the following in response to the above standards:

The proposed lights, meet the intent of the Community Use Zone. The lights further improve the land for community purposes with minor manageable impact on adjoining land use/development. Council should be satisfied that the proposed lights will have a minimal impact on the adjoining properties.

Overshadowing

The two (2) lights on the north eastern boundary may cast a minor shadow on the Stanley Street residential lots during sunset. This is considered a minor impact on the adjoining land given the narrow width of the shadow, the existing use rights of the Recreation Ground and the shadow would be cast across existing sheds, trees and other outbuildings on the adjoining land. It is not considered a detrimental impact on the backyard amenity of the residential land and would not obstruct sunlight from habitable rooms of the dwellings. It is noted that the proposed lights on south western side of the oval will impact the recreation ground only.

Lighting

The Applicant has door-knocked and discussed the lights with the adjoining property owners. The Application was also advertised and all adjoining owners contacted per Section 57 of the Act. No comment or representation was received.

The Applicant, states that the consultant electrical engineer will design the lighting to conform with the Australian Standard for lighting in sports grounds at a semi-professional level and the Performance Criteria for external lighting in the Draft Interim Planning Scheme (scheme not yet declared).

There is also an Australian Standard for outdoor lighting, 'The Australian Standard for the Control of the obtrusive effects of outdoor lighting (AS/NZS 4282-1997)'. This Standard was prepared by the Standards Australia Committee to be used Australia wide to mitigate and control the impact of outdoor lighting.

The Standard recognises that with any outdoor lighting it will rarely be possible to contain all light within the boundaries of the property on which the lighting system is installed. Some light will inevitably be spilled outside the property boundaries, either directly or by reflection. The determination of when the spill light becomes obtrusive to others is difficult since both physiological and psychological effects are involved.

It is generally the role of Local government to control the obtrusive effects of outdoor lighting through the development approvals process, and in resolving neighbourhood disputes involving residents who experience discomfort or annoyance from nearby outdoor lighting installations.

Some local government authorities have applied restrictions on the frequency of use and hours of operation of outdoor lighting, and on the levels of light spilled beyond the boundaries of the subject site. The objective of this Standard is to provide a common basis for assessment of the likely effects of developments that involve the provision of outdoor lighting. However, it should be noted that the potentially obtrusive effects of the lighting will normally be only one of a number of environmental considerations that will need to be addressed. Compliance with this Standard, i.e. with the recommended limits for the various light technical parameters, will therefore not usually be the sole basis for the approval of particular development proposals.

The proposed lights, will invariably lead to some light spillage into adjoining property and the lights will be visible from other private property and public vantage points in the township.

Council must therefore be satisfied that the amount of spillage, and the visibility of the lighting, is not considered at the detriment of the local area. In consideration of this matter and the Australian Standards, Council Officers recommend approval of the lights for the following reasons:

- The lights will be used for training in the evening, on average two nights per week, during the winter months only.
- The occasional night game during the winter months
- The Applicant has stated the flood lights will not be operating after 9pm but has since written to the Planning Authority requesting some discretion over the operating times to allow for the occasional extension of operating times with prior written approval from the General Manager.
- The lights can be isolated to light only parts of the ground, i.e. isolated to light only one half of the ground during training
- The lux levels of the lights can be altered
- The lights can be further baffled should they cause any nuisance
- The contractor will need to prepare a lighting plan prior to installation to ensure effective lighting of the oval and to minimise the impact on adjoining properties. This should be approved by the Council's Manager of Development and Environmental Services prior to the lights being installed.
- The Electrical Engineer may also need to increase the height of the lights to reduce direct light spill into the adjoining properties to allow for a steeper angle of light projection and concentration.



Photo 1_Photo taken looking north west. The photo demonstrate the location of the Stanley Street dwellings, the rear boundary of the recreation ground, and the approximate location of one of the light poles.

Historic Precinct Special Area

Development within the Historic Precinct Special Area must be in accordance with the following principles. Council will note the standards of the historic precinct special area are mainly concerned with new buildings:

- a. scale, roof pitch, building height, form, bulk, rhythm, materials and colour of new buildings should be appropriate to the site, adjacent buildings, and the heritage values of the local streetscape, taking into account the intent of the Special Area;
- b. buildings should provide a strong edge to the street consistent with the prevailing building line;
- c. the visual relationship between the existing and new buildings should be considered, with new buildings avoiding visually dominating neighbouring historic buildings;
- *d.* where feasible, additions and new buildings should be confined to the rear of existing buildings;

- e. architectural details and openings for windows and doors to visually prominent facades shall respect the historic character in terms of style, size, proportion and position;
- f. outbuildings are generally to have a gabled, corrugated roof with an angle of pitch matching that of the primary building on the land, and with differentiated colouring of the exterior walls and roof so as to also match that of the primary building on the land;
- g. fences along street boundaries of properties, including both main and side streets should be:
 - a. between 900mm and 1000mm high, with a maximum of 1200mm for posts;
 - b. vertically articulated, (such as with dowel-and-rail, picket or palisade fences), and should not be horizontally articulated, (such as with post and rail fences); and
 - *c.* "*transparent*" or "*open*" *in appearance, that is, the distance between dowels or pickets, etc, should be such that the fence does not appear solid;*
 - d. *hedges along street boundaries, including both main and side streets, are acceptable provided they are kept to the height indicated for fences in (vii), above.*

The flood lighting is defined as Miscellaneous development of an existing land use (Public Park). The impact on the historic precinct is considered minimal given the purpose of a recreation ground and given the existing built infrastructure of the Recreation Ground. There is also sufficient separation distances between the lights and any prominent heritage listed properties.

The lights will be visible from public vantage points within the town, but consideration should be given to the narrow width of the light poles and the use of galvanised steel (galvanised steel will oxidise to a more appropriate/neutral grey colour).

Council should also consider the intent of the Community use zone, to encourage and develop use of community land and the objectives of the Planning Scheme to, specifically:

- make efficient and effective utilisation of infrastructure and services; and
- to ensure the safety and health of residents through the appropriate, adequate and equitable provision of facilities and services and
- to minimise the potential environmental and land use conflicts between different land use activities; and
- to provide sufficient land and facilities for the recreational and open space needs of residents and visitors

CONCLUSION

This report has assessed a proposal to build four (4) new flood lights at the Oatlands Recreation Ground.

The lights are considered Miscellaneous development of an existing land use in the Community Use zone and within the Historic Precinct Special Area.

No representations or comment were received during the statutory advertising of the Development Application.

The Development Application has met the relevant standards of the Planning Scheme for development of an existing land use and in meeting the objectives of the Planning Scheme.

To ensure minimal light spillage (direct light and glare) on the adjoining properties the developer must submit a final light design plan to demonstrate measures to mitigate impact on nearby sensitive land use/development.

It is recommended the Application is approved and a Permit issued with conditions and advice.

RECOMMENDATION

THAT, in accordance with the provisions of the *Southern Midlands Planning Scheme 1998* and section 57 of the *Land Use Planning & Approvals Act 1993*, Council approve the application for Sport Ground Flood Lighting (4 new 23m light poles to replace former light poles) on land described as the Oatlands Recreation Ground, High Street Oatlands and that a permit be issued with the following conditions:

CONDITIONS

General

1) The use or development must be carried out substantially in accordance with the application for planning approval, the endorsed drawings and with the conditions of this permit and must not be altered or extended without the further written approval of Council.

Amenity

2) The external surface of the light pole must be a non-reflective coating (galvanised steel is acceptable).

Lighting Plan

3) The developer must submit a final lighting design plan, prepared by a suitably qualified and experienced person for approval by the Manager of Development of Environmental Services. The plan is to ensure the final light installation will not unreasonably impact the amenity of nearby land.

Hours of Operation

4) The flood lighting must not operate after 9.30pm unless the operator is given written approval by the General Manager at least one (1) month prior to the event.

Construction Amenity

5) The development must only be carried out between the following hours unless otherwise approved by the Council's Manager of Development and Environmental Services:

Monday to Friday	7:00 a.m. to 6:00 p.m.
Saturday	8:00 a.m. to 6:00 p.m.
Sunday and State-wide public holidays	10:00 a.m. to 6:00 p.m.

- 6) All works associated with the development of the land shall be carried out in such a manner so as not to unreasonably cause injury to, or prejudice or affect the amenity, function and safety of any adjoining or adjacent land, and of any person therein or in the vicinity thereof, by reason of:
 - a. Emission of noise, artificial light, vibration, odour, fumes, smoke, vapour, steam, ash, dust, waste water, waste products, grit or otherwise.
 - b. The transportation of materials, goods and commodities to and from the land.
 - c. Obstruction of any public footway or highway.
 - d. Unsightly appearance of any building, works or materials.
 - e. Any accumulation of vegetation, building debris or other unwanted material must be disposed of by removal from the site in an approved manner. No burning of such materials on site will be permitted unless approved in writing by the Council's Manager of Development and Environmental Services.
- 7) The developer must make good and/or clean any footpath, road surface or other element damaged or soiled by the development to the satisfaction of the Council's Manger of Works and Technical Services.

The following advice applies to this permit:

- A. This Planning Permit is in addition to a Building Permit. Construction and site works must not commence until a Building Permit has been issued in accordance with the *Building Act 2000*.
- B. It is the responsibility of the developer to contact the State Emergency Services and the Civil Aviation Safety Authority ascertain any further approvals regarding the height of the poles and the use of the land for emergency helicopter landings.

C/14/12/045/19911 DECISION

Moved by Clr A O Green, seconded by Clr D F Fish

THAT, in accordance with the provisions of the *Southern Midlands Planning Scheme* 1998 and section 57 of the *Land Use Planning & Approvals Act 1993*, Council approve the application for Sport Ground Flood Lighting (4 new 23m light poles to replace former light poles) on land described as the Oatlands Recreation Ground, High Street Oatlands and that a permit be issued with the following conditions:

CONDITIONS

General

1) The use or development must be carried out substantially in accordance with the application for planning approval, the endorsed drawings and with the conditions of this permit and must not be altered or extended without the further written approval of Council.

Amenity

2) The external surface of the light pole must be a non-reflective coating (galvanised steel is acceptable).

Lighting Plan

3) The developer must submit a final lighting design plan, prepared by a suitably qualified and experienced person for approval by the Manager of Development of Environmental Services. The plan is to ensure the final light installation will not unreasonably impact the amenity of nearby land.

Hours of Operation

4) The flood lighting must not operate after 9.30pm unless the operator is given written approval by the General Manager at least one (1) month prior to the event.

Construction Amenity

5) The development must only be carried out between the following hours unless otherwise approved by the Council's Manager of Development and Environmental Services:

Monday to Friday	7:00 a.m. to 6:00 p.m.
Saturday	8:00 a.m. to 6:00 p.m.
Sunday and State-wide public holidays	10:00 a.m. to 6:00 p.m.

- 6) All works associated with the development of the land shall be carried out in such a manner so as not to unreasonably cause injury to, or prejudice or affect the amenity, function and safety of any adjoining or adjacent land, and of any person therein or in the vicinity thereof, by reason of:
 - a. Emission of noise, artificial light, vibration, odour, fumes, smoke, vapour, steam, ash, dust, waste water, waste products, grit or otherwise.
 - b. The transportation of materials, goods and commodities to and from the land.
 - c. Obstruction of any public footway or highway.
 - d. Unsightly appearance of any building, works or materials.
 - e. Any accumulation of vegetation, building debris or other unwanted material must be disposed of by removal from the site in an approved manner. No burning of such materials on site will be permitted unless approved in writing by the Council's Manager of Development and Environmental Services.
- 7) The developer must make good and/or clean any footpath, road surface or other element damaged or soiled by the development to the satisfaction of the Council's Manger of Works and Technical Services.

The following advice applies to this permit:

- A. This Planning Permit is in addition to a Building Permit. Construction and site works must not commence until a Building Permit has been issued in accordance with the *Building Act 2000*.
- B. It is the responsibility of the developer to contact the State Emergency Services and the Civil Aviation Safety Authority ascertain any further approvals regarding the height of the poles and the use of the land for emergency helicopter landings.

CARRIED.

Vote For	Councillor	Vote Against
\checkmark	Mayor A E Bisdee OAM	
\checkmark	Clr A R Bantick	
\checkmark	Clr E Batt	
\checkmark	Clr B Campbell	
\checkmark	Clr D F Fish	
\checkmark	Clr A O Green	



Application No.: 2014 5842776

Use this form to apply for planning approval in accordance with section 57 and 58 of the Land Use Planning and Approvals Act 1993 (the Act).

Application for Planning Approval – Use and Development for Commercial, Industrial, Agricultural and other Development

Officer's name	Damian Mackey		Date:	s: V No: 4th November 2014
	Dannan machoy			4 110/6/100/2014
Applicant, (Owner & Contact Details:			
Provide details	of the Applicant and Owner of the lan	nd. (Please print)		
Applicant:	Southern Midlands Council			
Address:	PO Box 21,		Phone No:	03 62593011
	Oatlands, Tasmania	7120	Fax: No:	03 62545014
Email:	abenson@southernmidlands	.tas.gov.au	Mobile: No:	0429 852 730
Owner:	As above			
Address:	10 00010		Phone No:	
			Fax: No:	
Present use	e of land/buildings:			578
Provide details	of the land, including street address,	title details and the exi	sting use.	
Address:	Oatlands Recreation Ground		Volume:	126116
	High Street, Oatlands	7120	Folio:	1
Existing Use	Recreation Ground			
Description	of Proposed Development:		1.50	NAME OF A DESCRIPTION OF A DESCRIPTION
	cial and industrial proposals pl	ease include detail	s of the activities pro	
he site.			o or the dourned pre	sposed to be carried out on
Jse	Community Use		Ple	ease use definitions in planning schem Schedule
Development:	Replace the existing recrea	tion/sports ground	flood lighting.	
	The existing timber poles ha	ave been condemn	ed. The existing po	les will be replaced with a
	new flood lighting design to			
	0000			,

Provide an estimate of the completed value of the proposed development works, including the value of all site works and any labour contributions by the Applicant-or the Owner.

Statem Mistropooounci	2	Write 'Nil' if no works are proposed, e.g. change of use
Kempton		
4.0 NOV 2011		

	f applicable)					
Existing hours:			New Proposed Hours			
Weekdays	am to	pm	Weekdays	am	to	pm
Saturday	am to	pm	Saturday	am	to	pm
Sunday	am to	pm	Sunday	am	to	pm
Employees: How many people are	at present emplo	oyed at the site?	NA			
How many people will	be employed im	plementation of	development? NA			
Does the proposal pro	ovide for access f	or disable people	e? NA yes □	no 🗆	√tick	
		÷ .	If so, identify on p	ans		
Commercial Traffic:						
Approximate number	of commercial ve	hicles servicing	the site at present: NA			
Approximate number	of commercial ve	hicles servicing	the site in the future: N/	٩		
Detail proposed mac amissions to air and			applicable including any			
Туре:			Quantity:			
					P	Please attach further details separ
s the access already Provided details:		√yes	or 🗆 no			
How many existing car	r spaces currently	y provide ?	How many new car sp	aces are	proposed	?
No change			Nil			
	g listed on the T	asmanian Herit	tage Register?	If so pla	ase attac	h a Works Application
s this site or building				n oo, pie		and reppication
s this site or building		D		provide	a copy of ver is app	the Works Exemption,
blease tick 🗌 Y	es or 🗌 No		RIAL TYPES and colours	provide which e	a copy of	the Works Exemption,
Describe all new stru	es or IN	building MATE	RIAL TYPES and colours	provide which e	a copy of ver is app	the Works Exemption, licable.
Describe all new stru	ies or 🗌 No	building MATE	RIAL TYPES and colours	provide which en	a copy of ver is app s will be i	the Works Exemption, licable.
Describe all new stru Four new lighting pole Walls Type	es or IN	building MATE	RIAL TYPES and colours galvanised finish. The exi	provide which e	a copy of ver is app s will be i	the Works Exemption, licable.
Describe all new stru Four new lighting pole Walls Type	ictures external	building MATE	RIAL TYPES and colours galvanised finish. The exi	provide which e	a copy of ver is app s will be i	the Works Exemption, licable.
Describe all new stru Four new lighting pole Walls Type	es approx23m	building MATE	RIAL TYPES and colours galvanised finish. The exi Colour Colour	provide which e	a copy of ver is app s will be i	the Works Exemption, licable.
Describe all new stru Describe all new stru Four new lighting pole Walls Type Noof Type Doundary fences, w Surfacing of a) acc	es approx23m	building MATE	RIAL TYPES and colours galvanised finish. The exi Colour Colour	provide which e	a copy of ver is app s will be i	the Works Exemption, licable.
Describe all new stru Four new lighting pole Walls Type i) Roof Type ii) Boundary fences, w	es approx23m walls etc cess road	building MATE	RIAL TYPES and colours galvanised finish. The exi Colour Colour	provide which e	a copy of ver is app s will be i	the Works Exemption, licable.
Describe all new stru Describe all new stru Four new lighting pole Walls Type) Roof Type i) Boundary fences, w y) Surfacing of a) acc p) parking area (s)	valls etc cess road	building MATE	RIAL TYPES and colours galvanised finish. The exi Colour Colour	provide which e	a copy of ver is app s will be i	the Works Exemption, licable.

Personal Information Protection Statement

The personal information that Council is collecting from you is deemed personal information for the purposes of the Personal Information Protection Act 2004. The intended recipients of personal information collected by Southern Midlands Council may be:

- · Officers within Southern Midlands Council;
- · Data service providers engaged by Council from time to time;
- Any other agent/contractor of Southern Midlands Council;

The supply of the information by you is voluntary. If you cannot provide or do not wish to provide the information sought, Southern Midlands Council may be unable to process your application or request.

Council is collecting this personal information from you for the purposes of managing, assessing, advising upon and determining the relevant application, or other Council related matters.

You may make application for access or amendment to your personal information held by Council.

Enquiries concerning this matter can be addressed to the Freedom of Information Officer, Southern Midlands Council, PO Box 21 Oatlands 7120 or Phone (03) 6254 5000.

Appli	icant's / Owners Declaration	APPLICANT	
accomp	reby apply for a planning permit to carry out the use and/or deve panying plans. I/we declare that the information contained in the nd documents attached to this application ("Documents"),	lopment described in this application and the form is correct. By providing Council with the	
1:			
3.	warrant to Council I own all copyright in the Documents or am right to grant the following authority;	a licensee of the copyright owner with the	
2.	 authorise Council to copy the Documents, attach copies to Agendas for any relevant Council meetings and release copies to the public upon request; and 		
3.	acknowledge Council is relying on my warranty and authorisation and may seek recovery of any damages suffered by it if my warranty and/or authority is incorrect.		
S	Signed (Applicant)	n/ /	
A	Andrew Benson, Deputy General Manager, Southern Midlands Cour	noil As	
D	Dated this 10 th November 2014		

Owner's Declaration	OWNER
I/we hereby give my/our permission for the lodgment of	this application.
Signed (Owner/s)	Signed (Owner/s)
Name/s (Please Print)	Name/s (Please Print)
Dated: day of 2	Dated: day of 2
Southern Miclands Courses	
Manution	

10 NOV 2014 Received



Damian Mackey Manager Development & Environmental Services Southern Midlands Council 85 main Street KEMPTON TAS 7030



Dear Damian

DEVELOPMENT APPLICATION OATLANDS RECREATION GROUND FLOOD LIGHTING

This letter is providing supporting information to the Development Application for the Proposed Flood Lighting of the Oatlands Recreation Ground.

This project consists of the erection of four 23m light poles at the Oatlands Recreation Ground. This has been brought about the condemning of some of the existing timber poles on the site. These existing timbers poles are approximately 13m in height, that facilitate a lighting function for the ground. Council has resolved to remove the existing poles and replace them with four new light poles that will comply with the Australia Standard for lighting sports grounds, at a semiprofessional lighting level of 200 lux for games and 100 lux for training.

It is anticipated that the football clubs (ie Oatlands and Mt Pleasant) will train on the ground using the lights on average of two nights per week during the lead up to the football season as well as during the season. It is also anticipated that the football club may wish to use the ground four times a year for night games.

As part of the tender pack for the design and construction of the new flood lighting, it is a requirement for the tenderers to detail the manner in which their design minimizes lighting spill to adjoining properties through modern light engineering design principles Southern Midlands Council

Kerneton 1 0 NOV 2014 celved

 Address all correspondence to: The General Manager, PO Box 21, Oatlands, Tasmania 7120

 Oatlands Office: 71 High Street, Oatlands
 Phone (03) 6254 5000
 Fax (03) 6254 5014

 Contract Street, Kempton Phone (03) 6259 3011
 Fax (03) 6259 1327
 Email Address: mail@southernmidlands tas.gov.au

 ABN 68 653 459 589
 ABN 68 653 459 589
 ABN 68 653 459 589
 ABN 68 653 459 589

I refer to the "Draft Interim Southern Midlands Planning Scheme" which is not currently in force; however it is my desire that these standards are the benchmark for our Flood Lighting Project. As such I have instructed our Consulting Electrical Engineering team to develop the tender package using the Performance Criteria detailed below

18.3.3 External Lighting

Objective

To ensure that external lighting does not have unreasonable impact on residential amenity on land within the Residential Zone

Performance Criteria 2

Flood lighting of sport and recreation facilities within 200m of a Residential Zone must satisfy all of the following;

- (a) Be necessary for sport and recreation use
- (b) Not operate after 9.00pm unless spill light does not unreasonably impact residential amenity of nearby land.

Whilst I did not complete the "business hours" section in the Planning Application, I confirm that in accordance with the abovementioned Scheme requirements, the flood lighting will not be operating after 9.00pm of an evening.

I have included an image of the light pole at the Pontville Recreation Ground which will provide an indication of the pole size. Indeed a visit to the Pontville Recreation Ground will provide you with a realistic understanding of what will be the end product that we envisage for the Oatlands Recreation Ground project.

Please contact me if you require any further information.

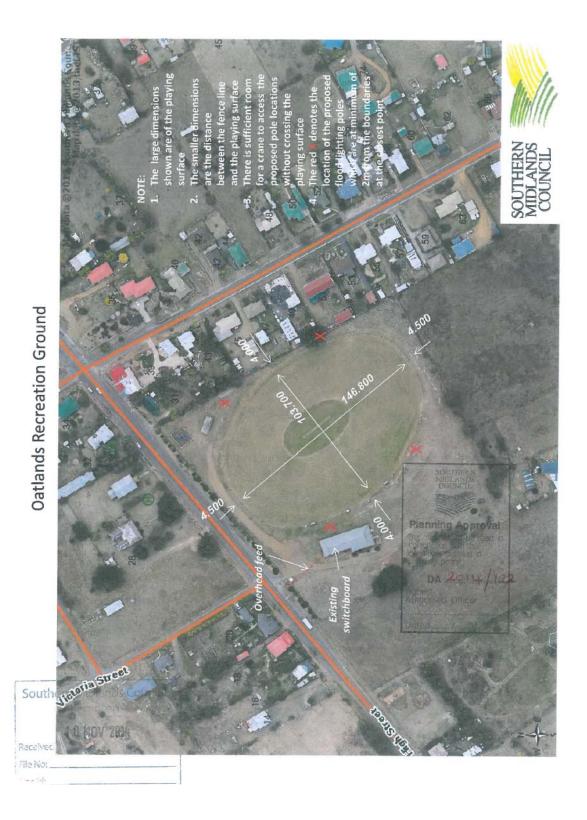
Regards

Andrew Benson Deputy General Manager

Encl

Development Application Image of the height of the Flocd Lighting at Pontville Site Plan Title SOUTHERN MEDIANDS COUNCIL Planning Approval This plan should be read in condition with the conditions detailed in planning permit DA 2014 122 Signed Authorised Officer

Southern Midlands Council Kernston 1 0 NOV 2014







RESULT OF SEARCH RECORDER OF TITLES Issued Pursuant to the Land Titles Act 1980



SEARCH OF TORRENS TITLE

VOLUME	FOLIO
126116	1
EDITION	DATE OF ISSUE
3	20-Feb-1998

SEARCH DATE : 10-Nov-2014 SEARCH TIME : 01.52 PM

DESCRIPTION OF LAND

Town of OATLANDS Lot 1 on Plan 126116 Being the land described in Conveyance 8/3797 Derivation : Part of 21A-1R-1P. Granted to Henry Bilton Derived from A16810

SCHEDULE 1

SOUTHERN MIDLANDS COUNCIL

SCHEDULE 2

Reservations and conditions in the Crown Grant if any C70271 LEASE to OATLANDS FOOTBALL CLUB INC of a leasehold estate for the term of 99 years from 15-April-1996 of a building erected on the said land within described as shown by a sketch diagram on the said lease Registered 17-Feb-1998 at noon (MF:25170/876)

UNREGISTERED DEALINGS AND NOTATIONS

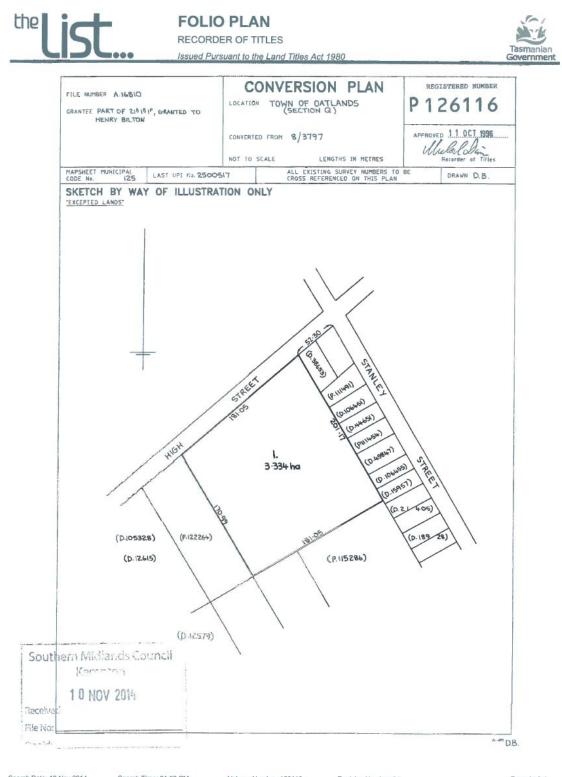
No unregistered dealings or other notations

	and the second s	
	Southern Midlands Council	
	Keen strong	
	1 0 NOV 2014	
	Received.	
1	File No:	
	Datie	

Department of Primary Industries, Parks, Water and Environment

Page 1 of 1 www.thelist.tas.gov.au

PUBLIC COPY



 Search Date: 10 Nov 2014
 Search Time: 01:53 PM
 Volume Number: 126116
 Revision Number: 01
 Page 1 of 1

 Department of Primary Industries, Parks, Water and Environment
 www.thelist.tas.gov.au

12.1.3 Development Application for a proposed Bottle shop - defined as a change of use – Off License/Liquor Outlet and Signage at 59 High St, Oatlands

File Reference:	T3124391 HIGH
REPORT AUTHOR: DATE:	PLANNING OFFICER (D CUNDALL) 8 TH DECEMBER 2014
ATTACHMENTS:	Development Application

THE PROPOSAL:

The Applicant S & B Adams has applied for a Planning Permit to change the use of a former shop on the corner of High Street and Church Street to a 'Cellarbrations' bottle shop with new signage. The development is in the Commercial Zone and the Historic Precinct Special Area.

The Applicants propose new signage and minor internal works as depicted in the attached 'Development Application'.

The Development Application is considered at Council's discretion for a liquor licensed establishment and for signage in the Historic Precinct Special Area.

The Applicant must also apply for (and obtain) an 'Off License' for the dedicated sale of liquor from a bottleshop as required under the *Liquor Licensing Act 1990*. This is separate to the Planning Assessment under the *Land Use Planning and Approvals Act 1993*.

The Application is recommended for approval subject to conditions and advice.

THE SITE

The building is located on the corner of Church Street and High Street in Oatlands. The building is an early to mid -20th century building that has been used as a shop and business premises over the years. There is also a residential flat at the rear of the shop.



Image 1 _Photo depicts the shop as taken November 2014. Photo was taken looking south along High Street.



Image 2 _Photo depicts the shop frontage as taken November 2014. Photo was taken looking east.

THE APPLICATION

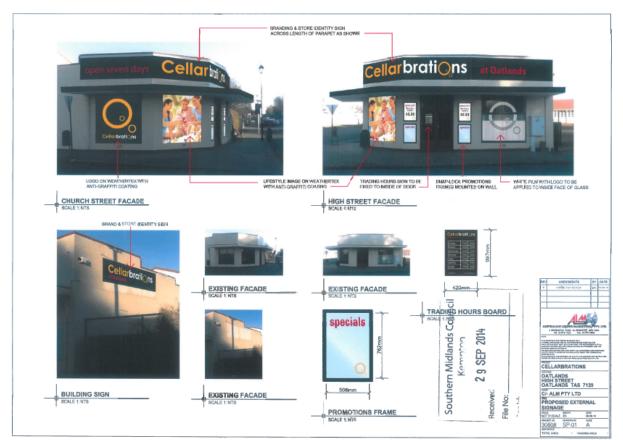
The Applicant submitted a completed Application form, a shop floor plan, a written explanation and a signage plan.

There is sufficient information for the Planning Authority and any member of the public to form a view on the Development Application and for Council Officers to assess under the relevant legislation.

Signage Plan

Council should be aware that the Applicant originally submitted a version of the signage plan which was not publicly advertised. Council Officers reviewed this plan and gave the Applicant a chance to alter the plan to better conform with the signage standards of the Planning Scheme. Of particular concern was the large 'Cellarbrations' wrap around sign on the parapet wall. A copy of this earlier plan is included below as 'Plate 1'.

Council will note the differences between the old version and the attached new version; in particular the large wrap around 'Open Seven Days - Cellarbrations – at Oatlands' which has now been altered and reduced in size.



Pate 1_Earlier Signage Plan submitted to Council – not publicly advertised.

Statutory Status

A liquor licensed establishment and new signage, of this type, in the Historic Precinct Special Area is at Council's discretion.

A discretionary use or development must be advertised in accordance with Section 57 of the *Land Use Planning and Approvals act 1993* for the statutory 14 day period.

Public Notification and Representation

The application was advertised, and all adjoining owners were notified on Saturday 14th November 2014 for the 14 day advertising period. No representations or comment were received.

Off License Application (Liquor Licensing Act 1990)

Council should note that the assessment process under the *Liquor Licensing Act 1990* for an 'off-license' is a separate process to a Planning permit and will consider public interest matters. Liquor licensing is not under the jurisdiction of Council and is not considered under the *Land Use Planning and Approvals Act 1993*.

In determining an Application for an Off License, the Commissioner for Licensing will consider Section 24 (a), "In considering an application for a liquor licence, the Commissioner or the Board must make a decision which, in the opinion of the Commissioner or the Board, is in the best interests of the community". This particular part of the legislation considers a whole range of issues concerned with the sale of alcohol in a community including reducing social harm.

Interested members of the public can lodge written submissions in regard to an off license application through the Liquor Licensing Tasmania (Department of Treasury and Finance).

PLANNING SCHEME ASSESSMENT

Zone: Commercial Zone

The Scheme gives priority to commercial use and development along High Street in Oatlands through the management of one zone. The Commercial Zone recognises land that is used, or has the potential to be used, for shops and businesses that primarily cater for the needs of the local population, tourists and other visitors.

The proposal largely meets the intent of the Commercial zone. That is to consolidate commercial activity in the High St of Oatlands and actively encourage further development and business in the township.

Intent of the Commercial Zone

The intent of the Commercial Zone is to:

• give priority to having suitable areas for shops and businesses and primarily cater for the needs of the local population and visitors to the area;

- strengthen the settlement of Oatlands as the primary focus for commercial use within the Council area;
- provide sufficient land to accommodate expected growth in local business activities that do not adversely impact surrounding residential areas;
- encourage consolidation of commercial uses and minimise potential impacts on surrounding residential areas;
- *encourage pedestrian access and improve the amenity and facilities of the public spaces to cater for resident and visitor use; and*
- ensure the efficient utilisation of infrastructure services.

The use and development of a new business in the High Street meets the intent of the Commercial Zone. The bottle-shop is located in an area accessible on foot and close to other businesses and amenities. This encourages people to park vehicles and walk between businesses rather than rely on vehicles for transport between businesses.

The land is adjoined by the Oatlands District High School and adjacent to the Post Office, and a Pub and Bakery. The proposed opening hours, between 12pm to 7pm Monday to Saturday and 12pm to 4pm on Sundays would not conflict with these nearby land uses.

Principles for Signage in the Historic Precinct Special Area

Signs within the Historic Precinct Special Area or on a site listed in Schedule 4, Buildings and Works of Historic Significance, should be developed in accordance with the following principles:

- signs must be located and designed so that they respect the architectural features of buildings and do not intrude upon the visual qualities of the townscape;
- the architectural characteristics of a building must remain visually dominant with the number of signs kept to a minimum and the size of signs limited to traditional locations;
- the design, materials, colours and layout of signs must be sympathetic to the period of the Historic Area or Site;
- signs should generally not have internal illumination;
- signs must directly relate to the owner, major tenant or principle function of the site;

- surviving early signs should be kept and protected;
- signs should be attached to buildings in such a way that they can be attached nd removed without damaging the heritage fabric. Generally, fixings should not be corrosive and should be into mortar joints where possible;
- corporate image requirements such as specific colours and logos must be minimised and otherwise adapted to suit the individual location and building;
- *new signs must not be painted onto previously unpainted surfaces; and*
- buildings should not have projecting signs placed significantly above awning level.

Council will note the use of corporate imagery and signage on the building. This is usually unacceptable in the more sensitive parts of the historic precinct special area. Council will recall some past development applications for corporate advertising and bold colours have been refused a planning permit and/or required considerable modification prior to installation.

The primary reason for these past decisions has been the location of the signage in the more sensitive parts of the historic precinct adjacent or alongside significant heritage buildings and townscape features. Proliferation and size of signage has also been a past concern.

This site, however, is a more modern 20th century building alongside a school with modern facilities. There are no heritage listed places adjoining the land.

The signage on the parapet wall of the building is considered acceptable given its location in a traditional location and similar to previous signage in this location. Council should note the proposed 'Cellarbrations Sign' is located over existing signage boards. The black background is also considered a more acceptable and a more neutral colour in the historic precinct.

The 'white film with logo' sign on the High Street window is considered acceptable in a location below the awning and given its minimalist colours.

The four (4) 'specials' signs flanking the entrance to the shop are acceptable with minimal impact on the streetscape and in a traditional location.

The building sign on the southern side of the building is acceptable given its location over an existing sign board and facing the side street i.e. does not dominate views of the High Street.

The 'Lifestyle Image' on the corner of the building is however not considered acceptable for the following reasons:

- The image depicted is bold and bright and detracts from the streetscape and would dominate any views of the street when looking south.
- The image is excessive, in addition to other 8 signs which all indicate the building is a bottle-shop.
- The image is not sympathetic to any heritage period in the town.
- The sign does not specifically relate to the major function of the site; and
- Large bold corporate type advertising in this location risks enabling a pathway for similar replacement advertising in the future i.e. should the sign be approved it could be replaced with a much brighter or even more inappropriate corporate sign or imagery.
- It is recommended that this corner of the building is left blank and any further signage on this window is subject to further Council Approvals.

The Planning Officer has discussed this matter with the Applicant.

CONCLUSION

This report has assessed the proposed change of use of a former shop to a bottle-shop at 59 High Street Oatlands.

The proposal is considered acceptable under the provisions of the *Southern Midlands Planning Scheme 1998*.

Any permit issued should include a condition that excludes the 'lifestyle' image on the corner of the building and advice informing the owner that any further signage will be subject to further Council Approval (prior to installation).

Council Officers have considered that the subject building has been previously used as a shop and the proposed operating hours are unlikely to impact on the amenity or use of nearby land.

The Development Application should be approved subject to conditions and advice.

RECOMMENDATION

THAT, in accordance with the provisions of the *Southern Midlands Planning Scheme 1998* and section 57 of the *Land Use Planning & Approvals Act 1993*, Council approve the application for an Off Licence/Liquor Outlet and Signage in the Historic Precinct Special Area at 59 High Street Oatlands with the following conditions:

General

1) The use or development must be carried out substantially in accordance with the application for planning approval, the endorsed drawings and with the conditions of this permit and must not be altered or extended without the further written approval of Council.

Signage

2) The sign described as the 'Lifestyle Image on weathertex with anti-graffiti coating' on the *Proposed External Signage* [plan] dated 6th November 2014 is not approved by this permit and must not be installed.

Hours of Operation

3) The use or development must only operate between the following hours unless otherwise approved by Council's Manager of Development and Environmental Services:

Monday to Friday	12:00 p.m. to 7:00 p.m.
Saturday	12:00 p.m. to 7:00 p.m.
Sunday	12:00 p.m. to 4:00 p.m.

Explanation of Condition

The 'hours of operation' condition is the hours of operation submitted in the Development Application. Any alteration to these hours will require the owner to apply in writing to the Manager of Development and Environmental Services in writing. Alteration to the hours may require further planning approval.

The following advice applies to this permit:

A. This Planning Permit does not imply that any other approval required under any other legislation has been granted.

Further Signage or Alteration to Signage

B. Any further signage or alteration to signage will require the developer to submit a proposed plan of signage prior to their installation. Signage shall comply with Schedule 6 Signs of the *Southern Midlands Planning Scheme 1998* and in accordance with the Tasmanian Heritage Council 'Practice Note 6 – Signs and Hoardings on Sites Listed in the Tasmanian Heritage Register'. The submitted plan shall be to the satisfaction of Council's Planning Officer.

C/14/12/064/19912 DECISION

Moved by Clr D F Fish, seconded by Clr B Campbell

THAT, in accordance with the provisions of the *Southern Midlands Planning Scheme* 1998 and section 57 of the *Land Use Planning & Approvals Act 1993*, Council approve the application for an Off Licence/Liquor Outlet and Signage in the Historic Precinct Special Area at 59 High Street Oatlands with the following conditions:

General

1) The use or development must be carried out substantially in accordance with the application for planning approval, the endorsed drawings and with the conditions of this permit and must not be altered or extended without the further written approval of Council.

Signage

2) The sign described as the 'Lifestyle Image on weathertex with anti-graffiti coating' on the *Proposed External Signage* [plan] dated 6th November 2014 is not approved by this permit and must not be installed.

Hours of Operation

3) The use or development must only operate between the following hours unless otherwise approved by Council's Manager of Development and Environmental Services:

Monday to Friday	12:00 p.m. to 7:00 p.m.
Saturday	12:00 p.m. to 7:00 p.m.
Sunday	12:00 p.m. to 4:00 p.m.

Explanation of Condition

The 'hours of operation' condition is the hours of operation submitted in the Development Application. Any alteration to these hours will require the owner to apply in writing to the Manager of Development and Environmental Services in writing. Alteration to the hours may require further planning approval.

The following advice applies to this permit:

A. This Planning Permit does not imply that any other approval required under any other legislation has been granted.

Further Signage or Alteration to Signage

B. Any further signage or alteration to signage will require the developer to submit a proposed plan of signage prior to their installation. Signage shall comply with Schedule 6 Signs of the *Southern Midlands Planning Scheme 1998* and in accordance with the Tasmanian Heritage Council 'Practice Note 6 – Signs and Hoardings on Sites Listed in the Tasmanian Heritage Register'. The submitted plan shall be to the satisfaction of Council's Planning Officer.

CARRIED

Vote For	Councillor	Vote Against
\checkmark	Mayor A E Bisdee OAM	
	Clr A R Bantick	
	Clr E Batt	
\checkmark	Clr B Campbell	
	Clr D F Fish	
	Clr A O Green	

MIT MERICALIERS COOL

Ree'd 2 9 SEP 2014

NOTES TO ACCOMPANY Det in **DEVELOPMENT APPLICATION FOR 59** HIGH ST OATLANDS

We anticipate that we will not need to make any structural changes to the building for this intended change of use. We will need to build a walk in cold room in the future but this would not impact on the building structure.

Car parking spaces would be as per when the shop was trading as an IGA store. When trading as an IGA I believe that there was minimal problems with parking in the vicinity of the store.

Any signage attached to the store will be professionally installed and would look as per the attached mock photo.

Commercial vehicles visiting the site would amount we believe to be around 2 per week (less than when trading as an IGA).

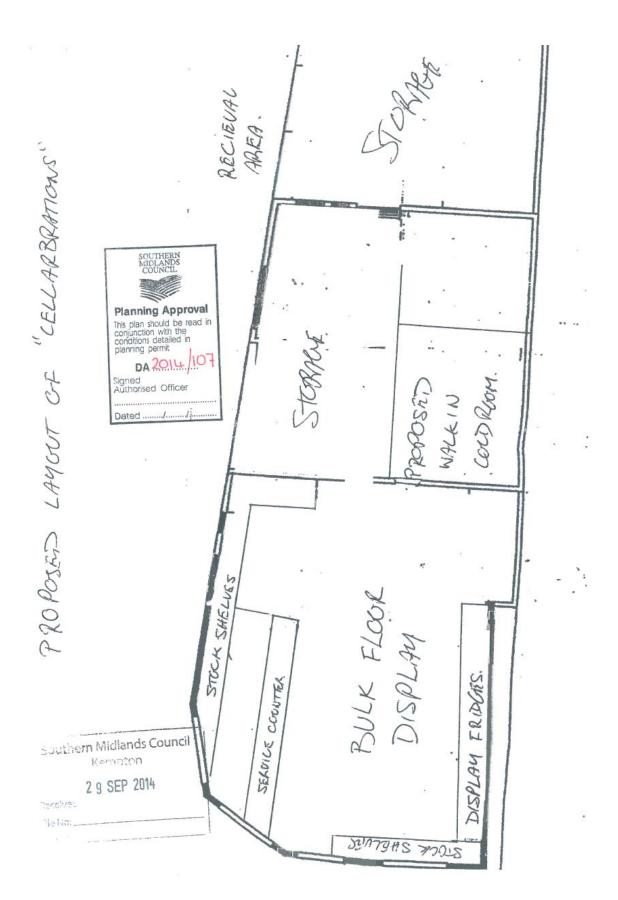
The layout of the store would change little from when trading as an IGA.

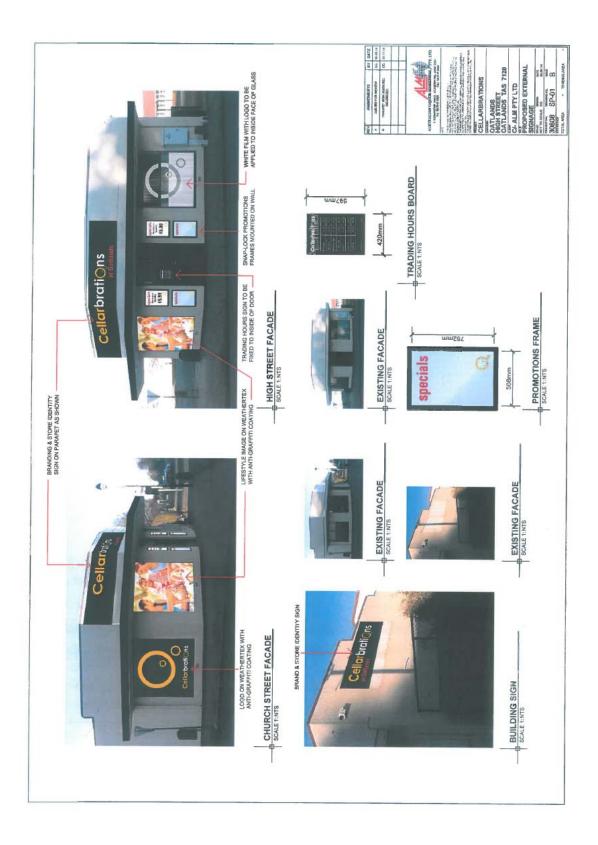
Any other information required please don't hesitate to contact me.

Regards

Shane Adams







12.2 SUBDIVISIONS

Nil.

12.3 MUNICIPAL SEAL (PLANNING AUTHORITY)

12.3.1 Councillor Information:- Municipal Seal Applied Under Delegated Authority to Subdivision Final Plans & Related Documents

Nil Report

R)

12.4.1 Council Workshop Outcomes – Southern Midlands Draft Interim Planning Scheme 2014

AUTHOR DATE	MANAGER DEVELOPMENT & ENVIRONMENTAL SERVICES AND MANAGER STRATEGIC PROJECTS 9 TH NOVEMBER 2014
ENCLOSURE	MINUTES – COUNCILLOR WORKSHOP 9 NOVEMBER 2014

PURPOSE

Confirmation of the outcomes of a Councillor workshop held on 9 November 2014 regarding the progressions of the draft Southern Midlands Draft Interim Planning Scheme 2014.

DISCUSSION

The purpose of the workshop was to consider the 'exposure draft' of the Tasmanian Planning Commission's report to the Minister for Planning detailing amendments to the Draft Southern Midlands Interim Planning Scheme 2014 that the Commission intends to recommend the Minister require Council to make before it is declared.

The (confidential) draft report was received on 3 December 2014 and the Commission has requested comments by 10 December.

Enclosed is a copy of the workshop minutes.

RECOMMEDNATION

THAT the minutes of the Councillor workshop held on 9 December 2014 regarding the draft compliance report of the Tasmanian Planning Commission for the draft Southern Midlands Interim Planning Scheme 2014 be endorsed.

C/14/12/070/19913 DECISION

Moved by Clr E Batt, seconded by Clr B Campbell

THAT the minutes of the Councillor workshop held on 9 December 2014 regarding the draft compliance report of the Tasmanian Planning Commission for the draft Southern Midlands Interim Planning Scheme 2014 be endorsed. **CARRIED**

Vote For	Councillor	Vote Against
\checkmark	Mayor A E Bisdee OAM	
\checkmark	Clr A R Bantick	
	Clr E Batt	
	Clr B Campbell	
\checkmark	Clr D F Fish	
	Clr A O Green	

13. OPERATIONAL MATTERS ARISING (STRATEGIC THEME – INFRASTRUCTURE)

13.1 ROADS

Strategic Plan Reference – Page 13	
1.1.1	Maintenance and improvement of the standard and safety of roads in the
	municipal area.
NGI	

Nil.

13.2 BRIDGES

Strategic Plan	Strategic Plan Reference – Page 14	
1.2.1	Maintenance and improvement of the standard and safety of bridges in the	
	municipality.	

Nil.

13.3 WALKWAYS, CYCLE WAYS AND TRAILS

Strategic Plan	Strategic Plan Reference – Page 14	
1.3.1	Maintenance and improvement of the standard and safety of walkways, cycle	
	ways and pedestrian areas to provide consistent accessibility.	
Nil.		

13.4 LIGHTING

Strategic Pla	nn Reference – Page 14
1.4.1a	Ensure Adequate lighting based on demonstrated need.
1.4.1b	Contestability of energy supply.
Nil	

Nil.

13.5 BUILDINGS

Strategic Plan Reference – Page 15	
1.5.1	Maintenance and improvement of the standard and safety of public
	buildings in the municipality.

Nil.

13.6 SEWERS

Strategic Plan Reference – Page 15	
1.6.1	Increase the capacity of access to reticulated sewerage services.
Nil.	

13.7 WATER

Strategic Plan Reference – Page 15	
1.7.1	Increase the capacity and ability to access water to satisfy development
	and Community to have access to reticulated water.
3.1.1	

Nil.

13.8 IRRIGATION

Strategic Plan Reference – Page 15		
1.8.1	Increase access to irrigation water within the municipality.	
Nil.		

13.9 DRAINAGE

Strategic Plan Reference – Page 161.9.1Maintenance and improvement of the town storm-water drainage systems.Nil.

13.10 WASTE

Strategic Plan Reference – Page 17	
1.10.1	Maintenance and improvement of the provision of waste management
	services to the Community.
3 714	

Nil.

13.11 INFORMATION, COMMUNICATION TECHNOLOGY

Strategic Plan Reference – Page 17	
1.11.1	Improve access to modern communications infrastructure.

Nil.

The meeting was suspended at 11.04 for a short break and resumed at 11.21 a.m.

13.12 OFFICER REPORTS – WORKS & TECHNICAL SERVICES (ENGINEERING)

Item 13.12.1 Manager – Works and Technical Services Report was deferred until later in the meeting.

14. OPERATIONAL MATTERS ARISING (STRATEGIC THEME – GROWTH)

14.1 **Residential**

Strategic Plan Reference – Page 18		
2.1.1	Increase the resident, rate-paying population in the municipality.	
Nil.		

14.2 TOURISM

Strategic Plan Reference – Page 19		
2.2.1	Increase the number of tourists visiting and spending money in the	
	municipality.	

Nil.

14.3 BUSINESS

Strategic Plan Reference – Page 20	
2.3.1a	Increase the number and diversity of businesses in the Southern Midlands.
2.3.1b	Increase employment within the municipality.
2.3.1c	Increase Council revenue to facilitate business and development activities (social enterprise)

Nil.

14.4 INDUSTRY

Strategic Plan Reference – Page 21	
2.4.1	Retain and enhance the development of the rural sector as a key economic
	driver in the Southern Midlands.
Nil.	

14.5 INTEGRATION

Strategic Plan Reference – Page 21		
2.5.1	The integrated development of towns and villages in the Southern	
	Midlands.	
2.5.2	The Bagdad Bypass and the integration of development.	
Nil.		

15 OPERATIONAL MATTERS ARISING (STRATEGIC THEME – LANDSCAPES)

15.1 HERITAGE

Strategic Plan Reference – Page 22	
3.1.1	Maintenance and restoration of significant public heritage assets.
3.1.2	Act as an advocate for heritage and provide support to heritage property
	owners.
3.1.3	Investigate document, understand and promote the heritage values of the
	Southern Midlands.

15.1.1 Heritage Project Officer's Report

AUTHOR	MANAGER HERITAGE PROJECTS (B WILLIAMS)
DATE	9 th DECEMBER 2014

ISSUE

Southern Midlands Heritage Projects – report from Manager Heritage Projects

DETAIL

During last three weeks, Southern Midlands Council heritage projects have included:

- Detailed project planning is being undertaken ahead of the commencement of the 5x5x5 project (late January).
- An application was submitted to the National Stronger Regions Fund for \$309,500.00 for restoration works to the Oatlands Commissariat and 79 High Street. Notification is expected in May 2015.
- Acquittal of the Southern Midlands Convict Sites project has been completed.

RECOMMENDATION

THAT the information be received.

C/14/12/074/19914 DECISION

Moved by Clr B Campbell, seconded by Clr A R Bantick

THAT the information be received. **CARRIED**

Vote For	Councillor	Vote Against
\checkmark	Mayor A E Bisdee OAM	
	Clr A R Bantick	
\checkmark	Clr E Batt	
	Clr B Campbell	
\checkmark	Clr D F Fish	
\checkmark	Clr A O Green	

15.2 NATURAL

Strategic Plan Reference – Page 23/24		
3.2.1	Identify and protect areas that are of high conservation value.	
3.2.2	Encourage the adoption of best practice land care techniques.	

15.2.1 Landcare Unit & Climate Change – General Report

File Ref: 03/082

AUTHOR	NRM PROGRAMS MANAGER – M WEEDING
DATE	9 TH DECEMBER 2014

ISSUE

Southern Midlands Landcare Unit and GIS Monthly Report

DETAIL

- The Bushlinks 500 project has concluded. Both Helen and Graham have been working full time to finalise the planting and the last site works necessary to complete the project. The project has exceeded the original target of 500Ha of site works by 15%. A final report is now being prepared and the project finances audited in preparation to report back to the Australian Government. A more detailed report on the project will be provided to the January meeting.
- Graham continues to do mapping work for Council's Development and Environmental Services staff, mainly in relation to minor Planning Scheme amendments.
- Minor maintenance works on trees and weeds continue on the Dulverton Walking Track. Signs reminding people (and their pets) to remain on the track and out of long grass areas have been placed at some locations due to the possibility of snakes. The Works Dept plans to mow of any long grass areas beside the track prior to the Xmas break.
- A preliminary meeting was held regarding irrigation of the oval at Mt Pleasant Recreation Ground utilising the Midlands Water Scheme water now at the site.
- At this stage there is no news on the funding application to remove a gorse patch recently found at the edge of Lake Dulverton. The outcome of the application under the '20 Million Trees' Grant round should be known prior to Xmas.
- There has been some late interest in the removal of the old Callington Mill cap located in Callington Park, but it is too early to report any more than that at this stage.

RECOMMENDATION

THAT the Landcare Unit Report be received and the information noted.

C/14/12/076/19915 DECISION

Moved by Clr B Campbell, seconded by Clr D F Fish

THAT the Landcare Unit Report be received and the information noted. **CARRIED**

Vote For	Councillor	Vote Against
\checkmark	Mayor A E Bisdee OAM	
\checkmark	Clr A R Bantick	
\checkmark	Clr E Batt	
	Clr B Campbell	
\checkmark	Clr D F Fish	
\checkmark	Clr A O Green	

15.3 CULTURAL

Strategic Plan Reference – Page 24		
3.3.1	Ensure that the Cultural diversity of the Southern Midlands is maximised.	
Nil.		

15.4 REGULATORY (OTHER THAN PLANNING AUTHORITY AGENDA ITEMS)

Strategic Plan Reference – Page 25	
3.4.1	A regulatory environment that is supportive of and enables appropriate
	development.

Nil.

15.5 CLIMATE CHANGE

Strategic Plan Reference – Page 25		
3.5.1	Implement strategies to address issues of climate change in relation to its	
	impact on Councils corporate functions and on the Community.	
NE1		

Nil.

16 OPERATIONAL MATTERS ARISING LIFESTYLE

16.1 COMMUNITY HEALTH AND WELLBEING

Strategic Pla	Strategic Plan Reference – Page 26	
4.1.1	Support and improve the independence, health and wellbeing of the	
	Community.	

Nil.

16.2 Уолтн

Strategic Plan Reference – Page 26		
4.2.1	Increase the retention of young people in the municipality.	
Nil.		

16.3 SENIORS

Strategic Pla	n Reference – Page 27
4.3.1	Improve the ability of the seniors to stay in their communities.

Nil.

16.4 CHILDREN AND FAMILIES

Strategic Plan Reference – Page 27	
4.4.1	Ensure that appropriate childcare services as well as other family related
	services are facilitated within the Community.

Nil.

16.5 VOLUNTEERS

Strategic Plan Reference – Page 27	
4.5.1	Encourage community members to volunteer.

Nil.

16.6 ACCESS

Strategic Plan Reference – Page 28		
4.6.1a	Continue to explore transport options for the Southern Midlands	
	Community.	
4.6.1b	Continue to meet the requirements of the Disability Discrimination Act	
	(DDA).	

Nil.

16.7 PUBLIC HEALTH

Strategic Plan Reference – Page 284.7.1Monitor and maintain a safe and healthy public environment.

Nil.

16.8 RECREATION

Strategic Plan Reference – Page 29 4.8.1 Provide a range of recreational activities and services that meet the reasonable needs of the Community.

Nil.

16.9 ANIMALS

Strategic Plan Reference – Page 29	
9.1 Create an environment where animals are treated with respect and do not	;
create a nuisance for the Community.	

16.9.1 Animal Control Report

AUTHOR	ANIMAL CONTROL OFFICER (G DENNE)
DATE	16 TH OCTOBER 2014

ISSUE

Consideration of Animal Control Officer's monthly report.

DETAIL

Refer Monthly Statement on Animal Control for period ending 31st November 2014.

RECOMMENDATION

THAT the information be received.

C/14/12/079/19916 DECISION

Moved by Clr R Bantick, seconded by Clr A O Green

THAT the information be received. **CARRIED**

Vote For	Councillor	Vote Against
\checkmark	Mayor A E Bisdee OAM	
\checkmark	Clr A R Bantick	
\checkmark	Clr E Batt	
	Clr B Campbell	
\checkmark	Clr D F Fish	
V	Clr A O Green	

SOUTHERN MIDLANDS COUNCIL MONTHLY STATEMENT ON ANIMAL CONTROL FOR PERIOD ENDING 31/11/2014

Total of Dogs Impounded:2Dogs still in the Pound:			
Breakdown	Being:		
ADOPTED	RECLAIMED	LETHALISED	ESCAPED
2			
MONEY RE	CEIVED		
Being For:			
	Pound		\$18.18
	Reclaims		
Dog Registrations			\$230.03
Kennel Licence Fee		ee	
Infringement Notices		ces	
Complaint Lodgement Fee		ment Fee	
	TOTAL		\$248.21
COMPLAINTS RECEIVED FOR PERIOD ENDING 31/11/2014			
Dog at Large:		2	
Dog Attacks:			
Request Pick-ups:		1	
After Hours Calls: TOTAL		7 10	
Number of Formal Complaints Received: Number of Infringement Notices Issued:			-
Animal Control Officer:			Garth Denne

16.10 EDUCATION

Strategic Plan Reference – Page 29		
4.10.1	Increase the educational and employment opportunities available within	
	the Southern Midlands.	

Nil.

17 OPERATIONAL MATTERS ARISING (STRATEGIC THEME – COMMUNITY)

17.1 RETENTION

Strategic Pla	an Reference – Page 30
5.1.1	Maintain and strengthen communities in the Southern Midlands.

Nil.

17.2 CAPACITY AND SUSTAINABILITY

Strategic Plan Reference – Page 30		
5.2.1	Build the capacity of the Community to help itself and embrace the	
	framework and strategies articulated through social inclusion to achieve	
	sustainability.	

Nil.

17.3 SAFETY

Strategic Plan Reference – Page 31		
5.3.1	Increase the level of safety of the community and those visiting or passing	
	through the municipality.	

Nil.

17.4 CONSULTATION AND COMMUNICATION

ł	Strategic Plan Reference – Page 31		
	5.4.1	Improve the effectiveness of consultation and communication with the	
		Community.	

Nil.

18. OPERATIONAL MATTERS ARISING (STRATEGIC THEME – ORGANISATION)

18.1 IMPROVEMENT

Strategic Plan Reference – Page 32		
6.1.1	Improve the level of responsiveness to Community needs.	
6.1.2	Improve communication within Council.	
6.1.3	Improve the accuracy, comprehensiveness and user friendliness of the Council asset	
	management system.	
6.1.4	Increase the effectiveness, efficiency and use-ability of Council IT systems.	
6.1.5	Develop an overall Continuous Improvement Strategy and framework	

Nil.

18.2 SUSTAINABILITY

Strategic Plan Reference – Page 33 & 34		
6.2.1	Retain corporate and operational knowledge within Council.	
6.2.2	Provide a safe and healthy working environment.	
6.2.3	Ensure that staff and elected members have the training and skills they need to undertake their roles.	
6.2.4	Increase the cost effectiveness of Council operations through resource sharing with other organisations.	
6.2.5	Continue to manage and improve the level of statutory compliance of Council operations.	
6.2.6	Ensure that suitably qualified and sufficient staff are available to meet the Communities needs.	
6.2.7	Work co-operatively with State and Regional organisations.	
6.2.8	Minimise Councils exposure to risk.	

Mr D Cundall (Planning Officer) left the meeting at 11.31 a.m.

18.2.1 Unrea	Unreasonable Complainant Conduct Policy	
AUTHOR	MANAGER, COMMUNITY & CORPORATE	
DATE	DEVELOPMENT (A BENSON) 9 TH DECEMBER 2014	
ENCLOSURE	Draft Version 1 Unreasonable Complainant Conduct Policy	
	Managing Unreasonable Compliant Conduct Practice Manual 2 nd Edition, NSW Ombudsman (on behalf of all Ombudsman's Offices across Australia)	
ISSUE	<i>,</i>	

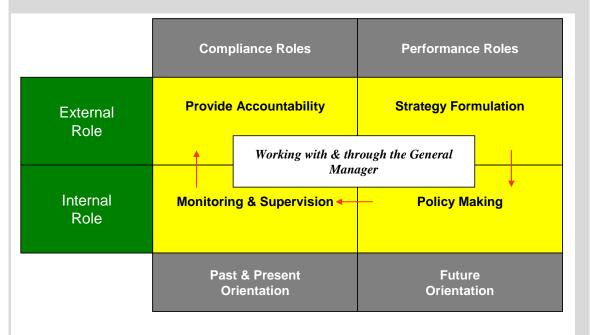
Unreasonable complainant conduct (UCC) has been an on-going problem for public sector organisations for many years. Local Government have been dealing with this issue (in some form) since it was first established, over 150 years ago. The issue was highlighted more than 25 years ago in a speech by the former High Court Justice Kirby, who observed that: One of the universal problems for the Ombudsman is the chronic complainer; people who feel passionately about their own cause and are uncompromising in their reaction to a negative conclusion on the part of the Ombudsman. Such people can sometimes cause a great deal of disproportionate disruption to the work of the Ombudsman and his staff. He continued: Of course, the Ombudsman already can decline to investigate matters. But vexatious complainants can cause a great deal of time The obvious point here is that Local Government is the first "port of call" in the loss. complaints process and indeed it is only when all reasonable responses have been exhausted by Council Officers, that the Complainant takes the issue to the Ombudsman. All of the matters referred to in Justice Kirby's statement will have first been experienced by Local Government prior to their elevation to the Ombudsman's attention.

This is a cost minimisation matter as well as a health, welfare and safety issue for both officers and the complainant alike.

BACKGROUND

FRAMEWORK FOR ANALYSING COUNCIL'S GOVERNANCE FUNCTION

The diagram below along with its explanation has been the subject of previous presentations to Council; however, it is meaningful to reflect on this governance framework when policy documents are presented to Council. As part of this framework it is important for Council to be aware of and monitor audits and related governance review mechanisms that are undertaken within the organisation, based on Council's strategies and policies.



DETAIL

The last Council meeting spent a considerable time discussing the matter of unreasonable complainant conduct and as a response to that discussion the Manager Community & Corporate Development was asked to meet with the Mayor, the General Manager, as well as the Manager Development & Environmental Services, to explore the issue and then develop a policy framework for managing such matters.

Research was undertaken and it was found that the combined Ombudsman's Offices around Australia had in recent times produced a draft policy and gone to the 2nd Edition of their Practice Manual on the subject. The draft policy has been adapted to the Southern Midlands requirements, whilst not losing the rigour and intent of the original draft. The attached draft policy is the product of that modification. It is important that the Practice Manual be adopted as a companion resource for the proposed policy as it

provides valuable support information for Managers and Officers alike to manage unreasonable complainant conduct in a professional and sensitive manner.

The policy seeks to divide Unreasonable Complainant Conduct into five categories of conduct:

- Unreasonable persistence
- Unreasonable demands
- Unreasonable lack of cooperation
- Unreasonable arguments
- Unreasonable behaviours

Draft versions 1 of the Unreasonable Complainant Conduct Policy, along with the 2nd Edition Practice Manual are tabled for Council's consideration. It is noted that this matter is covered to some extent in other Council policies/documents, namely SMC Customer Service Charter, Development & Environmental Services Regulatory Complaints Policy, Dog Management Policy, SMC Enforcement Policy, along with the general Complaints Management System. Once this proposed policy has been adopted (with or without modification) the remaining policies and procedures will be reviewed to provide a comprehensive and well-articulated framework in which to manage Customer and Staff expectations in a transparent and timely manner.

As Councillors are aware, the process for any policy document is, that it is tabled at one meeting and then "lays on the table" until the next meeting, to enable Councillors sufficient time to work through and consider all of the ramifications of the strategy/policy, before the document is finally considered for adoption at the following meeting.

RECOMMENDATION

THAT Council

- 1. Receive and note the report;
- 2. Consider the Unreasonable Complainant Conduct Policy draft version 1 for adoption at the January 2015 Council meeting
- 3. Consider the Unreasonable Complainant Conduct Practice Manual 2nd Edition for adoption as a resource to support the proposed Unreasonable Complainant Conduct Policy at the January 2015 Council meeting

C/14/12/086/19917 DECISION

Moved by Clr B Campbell, seconded by Clr E Batt

THAT Council

- 1. Receive and note the report;
- 2. Consider the Unreasonable Complainant Conduct Policy draft version 1 for adoption at the January 2015 Council meeting
- 3. Consider the Unreasonable Complainant Conduct Practice Manual 2nd Edition for adoption as a resource to support the proposed Unreasonable Complainant Conduct Policy at the January 2015 Council meeting

CARRIED

Vote For	Councillor	Vote Against
\checkmark	Mayor A E Bisdee OAM	
\checkmark	Clr A R Bantick	
	Clr E Batt	
	Clr B Campbell	
\checkmark	Clr D F Fish	
	Clr A O Green	

18.3 FINANCES

Strategic Plan Reference – Page 34 & 35		
6.3.1	Communities finances will be managed responsibly to enhance the	
	wellbeing of residence.	
6.3.2	Council will maintain community wealth to ensure that the wealth enjoyed	
	by today's generation may also be enjoyed by tomorrow's generation.	
6.3.3	Council's finance position will be robust enough to recover from	
	unanticipated events, and absorb the volatility inherent in revenues and	
	expenses.	
6.3.4	Resources will be allocated to those activities that generate community	
	benefit.	

18.3.1 Monthly Financial Statement (November 2014)

File Ref: 3/024

AUTHOR	FINANCE OFFICER (C Pennicott)
DATE	5 th December 2014

Refer enclosed Report incorporating the following: -

- a) Statement of Comprehensive Income 1st November 2014 to 30th November 2014 (including Notes)
- b) Current Expenditure Estimates
- c) Capital Expenditure Estimates

Note: Refer to enclosed report detailing the individual capital projects.

- d) Rates & Charges Summary as at 4th December 2014
- e) Cash Flow Statement –November 2014

Note: Expenditure figures provided are for the period 1^{st} November to 30^{th} November 2014 - approximately 42% of the period.

Comments

A. Current Expenditure Estimates (Operating Budget)

Strategic Theme – Infrastructure

- **Sub-Program** – **Lighting** - expenditure to date (\$43,114 – 47.94%). Expenditure relates to Aurora expenses payable quarterly. Two instalments have been paid.

Strategic Theme – Growth

- **Sub-Program** – **Business** - expenditure to date (\$110,377–166.61%). Works undertaken on a recharge basis (e.g. Stornoway Contract – not included in original budget). Expenditure will be offset by income received.

Strategic Theme – Lifestyle

- **Sub-Program Aged** expenditure to date (\$1331 88.78%). Expenditure consists of payments associated with the Healthy Communities Initiative which are recovered via operational grants.
- **Sub-Program Childcare** expenditure to date (\$5,071 67.61%). Expenditure includes the annual payment of \$5,000 Grant to the Brighton Family Day Care.
- Sub-Program Volunteers expenditure to date (\$14,786 42.86%). Expenditure includes amounts payable to the SMC Small Community Grants Program 2014.
- **Sub-Program Animals** expenditure to date (\$37,572 53.60%). Expenditure includes \$3,885 professional fees for legal representation relating to dangerous dogs.

Strategic Theme – Community

- **Sub-Program Capacity** expenditure to date (\$18,484 –52.77%). Expenditure relates to annual donations and sponsorship. Including \$4,545 support for MILE and disbursement of the remaining \$5,000 to the Tunbridge Town Hall for the sale of the Tunbridge Fire Station land.
- Sub-Program Consultation expenditure to date (\$3,473 68.51%). Expenditure of \$2,488 relates to Aurora expenses associated with the operation of the Radio Station (Transmitter Tower). Apportionment of expenses to be addressed through joint negotiation with Radio Station.

Strategic Theme – Organisation

- Strategic Theme Improvement expenditure to date (\$13,844 135.73%). All costs relate to the joint OH&S / Risk Management project being undertaken by six participating Councils under a resource sharing agreement. The cost of the project is to be shared between the six (6) Councils with revenue coming back to Southern Midlands.
- **Sub-Program Sustainability** expenditure to date (\$956,933 47.98%). Includes annual insurance renewals payable at the commencement of the financial year.

B. Capital Expenditure Estimates (Capital Budget)

Nil.

RECOMMENDATION

THAT the information be received

C/14/12/089/19918 DECISION

Moved by Clr A O Green, seconded by Clr D F Fish

THAT the information be received. **CARRIED**

Vote For	Councillor	Vote Against
\checkmark	Mayor A E Bisdee OAM	
\checkmark	Clr A R Bantick	
\checkmark	Clr E Batt	
	Clr B Campbell	
\checkmark	Clr D F Fish	
\checkmark	Clr A O Green	

Income General rates User Fees (refer Note 1) Interest Government Subsidies Contract Income Other (refer Note 2) Sub-Total Grants - Operating Grants - Operating Total Income Expenses Employee benefits Materials and contracts Opereciation and amortisation Finance costs Contributions Other Total expenses Surplus (deficit) from operations Grants - Capital (refer Note 3) Donations	ოოო აი	Amnual Budget 4,384,707 \$ 613,43705 \$ 245,000 \$ 27,750 \$ 308,188 \$ 3,851,335 \$ 3,654,818 \$ 863,958 \$ 3,530 \$ 3,500 \$ 3,500 \$ 3,500 \$ 3,500 \$ 3,500 \$ 3,500 \$ 3,500	FOR THE FERIOD Ist JULY 2014 to 30th NOVEMBER 2014 as at 30TH NOVEMBER % as at 30TH NOVEMBER % as at 30TH NOVEMBER % 33,276 99.3% Budge 47,551,968 99.3% Budge 33,276 34.0% 33,276 0.0% Heavy 137,710 44.7% 137,710 44.7% 1,616,887 49.7% EAGS (1,616,887 49.7% EAGS (1,616,887 49.7% EAGS (1,6437,028 37.3% Less R 1,114,680 41.0% 1,114,680 44.1% 1,114,680 44.1% 1,21,759 53.3% Higher 4,5613 25.0% Fire Se 1,21,759 53.3% Higher 2,193,616 233.9% Less R 2,193,616 233.9% Less R 2,193,616 233.9% Less R 2,193,616 233.9% Less R 2,193,616 233.9% Less R	 RIOD NOYEMBER 2014 Comments S Comments 99.3% Budget includes interest & Penalties to be imposed to end of June 2015 45.0% 99.3% Budget includes interest & Road Rescue MAIB reimbursements 0.0% Heavy Vehicle Licence Fees & Road Rescue MAIB reimbursements 0.0% Heavy Vehicle Licence Fees & Road Rescue MAIB reimbursements 0.0% Heavy Vehicle Licence Fees & Road Rescue MAIB reimbursements 0.0% Heavy Vehicle Licence Fees & Road Rescue MAIB reimbursements 0.0% Heavy Vehicle Licence Fees & Road Rescue MAIB reimbursements 0.0% Heavy Vehicle Licence Fees & Road Rescue MAIB reimbursements 0.0% Heavy Vehicle Licence Fees & Road Rescue MAIB reimbursements 37.3% Less Roads - Resheeting Capitalised 37.3% Higher than budget due to Private Works expenditure 44.1% 25.0% Fire Service Levies 2.0% 2.0%
Sale Proceeds (Plant & Machinery) Net gain / (loss on disposal of non-current assets)	50 AS	\$ \$ \$	ы Э	0.0% 0.0% Budget Amount - Sale of Lots - Kandara Court
Surplus / (Deficit)	ዏ	416,224 \$	2,263,204	-543.7%

STATEMENT OF COMPREHENSIVE INCOME FOR THE PERIOD 1st JULY 2014 to 30th NOVEMBER 2014

ludes:	
,813) inc	
et \$614	
ses (Budg	
User Fe	I which Due are the
Income	All athen
-	

হ হ হ হ হ হ হ হ হ হ হ হ হ হ হ হ হ হ হ	08,188) includes: \$ utions \$5 \$5 \$5 \$5 \$5 \$5 \$5 \$5 \$5 \$5 \$5 \$5 \$5	318,000 \$ 76,188 \$ 4,000 \$ 4,000 \$ 308,188 \$ 308,188 \$ 445,213 \$	107,927 276,861 109,062 18,769 9,879 137,710 2,400	33.9% Actual Income Received (I.e. excluding Debtors) 143.1% 8.2% 0.0% 0.0% 0.0% To be claimed in March 2015
- S	milia Day Awards	n - va	1,091	
ა ა	- Communities For Children	- 45-	1,091	
	raiia Day Awards thy Communities Initiative \$	\$ \$	1,973 3,604	

SOUTHERN MIDLANDS COUNCIL : CURRENT EXPENDITURE 2014/15

SUMMARY SHEET

PROGRAM	TOTAL	REVISED BUDGET (GRANTS & OTHER REIMBURSEMENTS)	ACTUAL AS AT 30 NOVEMBER 2014 42%	VARIANCE (+/-)	% BASED ON REVISED BUDGET 100%
					100 /8
INFRASTRUCTURE					
Roads	3044345	3044345	1389305	1655040	
Bridges	415869	415869	165247	250622	45.64
Walkways	178627	178627	65894	112733	39.74
Lighting	89995	89995	43144	46851	36.89
Irrigation	00000	03333	0	10004	47.94
Drainage	77923	77923	24187	53736	31.04
Waste	575204	575204	194514	380690	33.82
Public Toilets	56304	56304	14962	41342	26.57
Communications	0	0	0	-10-2	0.00
Signage	12300	12300	1317	10983	10.71
INFRASTRUCTURE TOTAL:	4450567	4450567	1898570	2551997	42.66
GROWTH					
Residential	0	0	0		0.00
Mill Operations	550291	550291	177920	372371	32.339
Tourism	201345	201345	81664	119681	40.56
Business	66250	66250	110377	-44127	166.61
Agriculture	5493	5493	0	5493	0.00
Integration	25350	25350	0	25350	0.00
GROWTH TOTAL:	848729	848729	369961	478768	43.59
Heritage	304709	304709	109164	1000.00	
Natural	147816	147816	37252	195545	35.83
Cultural	14/010	14/010	37232	110564	25.205
Regulatory	832085	832085	365681	466404	0.005
Climate Change	37739	37739	4210	33529	43.85
ANDSCAPES TOTAL:	1322349	1322349	516306	806043	39.045
LIFESTYLE					
fouth	205731	205731	52088		
Aged	1500	1500	1332	153643	25.329
Childcare	7500	7500	5071	168 2429	88.789
/olunteers	34500	34500	14786	19714	67.619
Access	6520	6520	0	6520	42.869
Public Health	7826	7826	903	6923	11.549
Recreation	380880	380880	142158	238722	37.329
Animals	70090	70090	37572	32518	53.609
Education	0	0	0	0	0.009
IFESTYLE TOTAL:	714547	714547	253909	460638	35.53%
OMMUNITY					
Retention	6	n	0	· .	0.000
Capacity	35025	35025	18484	16541	0.00%
afety	56650	56650	20859	35791	36.82%
Consultation	5070	5070	3473	1597	68.51%
Communication	12125	12125	1682	10443	13.87%
OMMUNITY TOTAL:	108870	108870	44497	64373	40.87%
RGANISATION	40000	10000			
nprovement	10200	10200	13844	-3644	135.73%
ustainability inances	1994595 244963	1994595 244963	956933 81071	1037662 163892	47.98%
					33.10%
RGANISATION TOTAL:	2249758	2249758	1051848	1197910	46.75%
OTALS	9694820	9694820	4135092	5559728	42.65%

			AS AT 30 NOVEMBER 2014	2				
INFRASTRUCTURE ROAD ASSETS	SETS			đ	BUDGET EXP	EXPENDITURE	VARIANCE	COMMENTS
Rosheeti	Rosheeting Program		Roads Resheeting (40.00 kims x 5.5 x 1.50mm x \$20 m3)	\$	\$ 000'009	201,444 \$	388,556	
Reseal Program	rogram		Roeds Resealing (as per agreed program)	*	300,000 \$	5	300,000	
Reconstru	Reconstruct & Seal		Golebrook Eidon Road - Vidnily Of Norm Housgos (200m)	**	26,400	-	26,400	
c		C1010027	Oatlands Stornor Road (Vioinity Of Halls) - 250metres	**	33,000 \$		33,000	
	Kelliove / Cut Bank Beak (DIEK)		Woodsdale Road / Turnack Main Rd Junction (30 mm Overlay) Woodsdale Road / Sovietion - Buncomode Addres (2000 - 2000 - 2000		6,400 \$	49	6,400	
			York Plains (vicnity of Greggs Road) - 300 metres	÷	48,40U 5 39,500 \$		48,400 39,600	
Construct	Construct & Seal (Unsealed Roads)	01020029	Willisme Broad - Ontion 1.1 bursting to Didge 250 acres			5		
			Belichentin Bood Annel at Bedaton - 4 on 20008 - 200 metres)		39,375 \$	\$20 \$	36,855	
			panishmony rwaq (and or bridge) - 100 martes		13,750 \$	6 1)	13,750	
Minor Set	Minor Seels (New)	C1020030	Nunns Road - Junction with Elderslie Main Road	89	2,000 \$	9	7,000	
		C1020031	Church Road	\$	10,000 \$	••	10,000	
		ZENDZDLD	Hasting Street Junction	÷	15,000 \$	**	15,000	
Unsealed	Unsealed - Road Widening	C1020034	Church Road (Corner widening)	*	20,000 \$	500 S	19,500	
			Yariington Road - Realignment	5	20,000 \$	11,023 \$		Budget Incis. \$11.023 expended 13/14
		C1020035	Estete Road (Survey Investigation Only - \$5,000)	\$	30,000 \$	8		
		C102003/	Tall Lane, Bagaad - Widening Characteritation Baad Bradau	es i	15,000 \$		15,000	
			nentra way owned	æ	5000 tz	8	20,000	
			Other:		° 09	i î î		
Junction	Junction Road Realignment/ Other	C1020026	Church Road -Realign (Intersection with Elderslie Road) - Survey & Acquisition	s	211,000 S	17,826 \$	193, 174 Budget Incls.	Budget Incls. \$16,044 expanded 13/14
		C1020040	Interlation Road- Corner Realignment (Rockton)	69	20,000 \$	6,692 \$		
		C1010007	Companie - Desus St. / Dires Street	1	8C,000 \$	67 -	63,000	
		C101002B	Campania - Reeve St/ Mail Street	1 7 1	25,600 \$	4,596 \$	21,005	
			Colabrank Main Road - Verne (Steiner St.). Show)			•	2,000	
			Turbridge Main Road Verge	n 14	3 000 5		20,250	
		C1010039	Woodsdale Road - Landslip Ares (vicinity Scotts Quarry)		15,000 \$		16.000	
		C1010042	Guard Reiling Quarry Town Road	60	-	6,225 \$	(6.225)	
			Woodsdale Road - Landslip Area(s) - Engineering Assessment	ŝ	9,700 S	•	002'6	
			York Plains Road (Camber adjustment)	60	5,000 \$	÷	5,000	
				47	1,641,475 \$	248,826 \$	1,392,650	

SOUTHERN MIDLANDS COUNCIL CAPITAL EXPENDITURE PROGRAM 2014-15

		AS AT 30 NOVEMBER 2014						
			đ	BUDGET	EXPENDITURE		VARIANGE	COMMENTS
BRIDGE ASSETS	C1030003	Brown Mountain Road (Coal River B637)	•	436,272	179,081	8 10	257,191	
	C1030028	eventation rough = Little Swanpur RV (B 1715) Rotherwood Broot Bridge (No. 1437)	6 9 4	336,335	3,225	%	333,110	
	C1030030			106,340	22,012	12 \$	134,328	
	C-103004	ucines ru (pouto) Mana Band (Plantas Cant. Satan	••		5 4	805 \$	(908)	
		Misme Noad (Dirraite Creek 651/5)	\$	142,600		9 30	142,600	
		Granamic Creek Koad (Granams Creek B2510) Elderslie Road	\$	61,672	1,304	8 8	80,368	
	C1030043	Daniels Road - Mershade Crk	49	26,440		\$	26.440	
		Noyes Koad (Limekiin Greek)	\$	60,129		-	BD 129	
	C1030006	Fields Road Bridge (B1851)	49		1.4	469 S	(1.469)	
		Inglewood Road (Tin Dish Rivulet B4289)	\$	212,650		-	212,650	
		Muddy Plains Road (Summerfield Creek 6417)	\$	107.290	69		006 201	
		Nala Road (Kittys Rivulet 64264)		107,290	. 03	- 40	107,290	Brade
		Sandy Lane (Red Rocks Race B4193)		56,950	65		56,950 \$	
				- 1	ĺ	- 1		
			~	1,723,968	\$ 207,996	36	1,516,972	
WALKWAYS		Footpaths - General (Program to be confirmed)	-	40.000				
		Cempania Township	,				ano on	
	C10400B5	- Resve Street (Vicinity of Store)	\$	10,000		s	10.000	
	C1040005	 Roove Streat (500 metres) 		80.000	8.396	98 98	71.614	
		 Review Management Plan (Site Plan) / Walking Tracks (Bush Reserve) 		5,000		-	5 000	
		Oatlands Township		-		1		
	C1040019	 Esplanade (Roadside Stopover to Infant School) 	\$	9.100	9.622	\$ 32	(223)	
		- High Street (Vicinity of School)	-	15.000		÷	15.000	
		 High Street (Vicinity of Pancake Parlour) 	**	6.000		- 10	6.000	
		 Church Street (K&G renewal) 	69	15,000		• • • •	15.000	
		Tunbridge Township				ł		
		- Various (to be confirmed)	s	7,800		*	7.800	
		Colebraak Township					-	
	C1010005	 Richmond Street 	8			5 68	(96)	
	C1040015	 Kerb & Gutter (Footpath Improvements) 	9	,		372 S	(372)	
		Parattah Township			i	,	6	
		 Tunnack Main Road (Link footpath existing to Bailey's Rd) 	\$	8,000		69+ ,	8,000	
			••	195,900	18,419	5 6	177,481	
IRRIGATION		Mt Pleasant Rec Grountd (10ML) - Balance	•0	8,262	1,528	8 8	6,734	
			-19	8.262	1.528	8	6.734	
							and a las	

SOUTHERN MIDLANDS COUNCIL CAPITAL EXPENDITURE PROGRAM 2014-15 AS AT 30 NOVEMBER 2014 Roads to Recovery 484,180

			CAPITAL EXTENDITURE PROGRAM 2014-15 AS AT 39 NOVEMBER 2014					
	DRAINAGE		Beocks	BUDGET		EXPENDITURE VAF	VARIANCE	COMMENTS
		0 400004 0	- Midland Hwy/ Swan St Drainage (McShane Property)	\$	22,500 3	977 1	22,500	
		C1080022	- orran cureet - verio a cuater (eastern a western side) + Hyland Crescent Cremonia	ю ю	241,882 \$	129,639 \$ 14,351 \$	112,244 But (14,351)	Budget - allocated in 2013/14
			Centremente - Resve Street Open Drain (North Of Telephone Box)	ŝ	45,000 \$	3,750 \$	41,250	
			voltenkein Straet (Starmwater)	ø		100 \$	(100)	
			Ostiands - Esolanada Stramweter Piniwa		2			
			- Barrack Street(towards Mason St)	o vo	10.000		(8,715) 10,000	
			- High St/Wellington Street Junction	\$	8 000 8		5,000	
		C1090019	- Stanley Stroet / Lake Duiverton - Extension - Weilington Streat /140 metres _ korh revieweed)	0 7 0	13,000 \$	1,007 \$	11,994	
			- William Street (Church St to Gay St)	o 49	10,000 \$	\$ 5986'LZ	(9.984) 10,000	
				49	359,382 \$	180,545 \$	178,837	
	WASTE	C110001	Waste Receptives	s	7,500 \$	9,117 \$	(1,617)	
				5	7,500 \$	9,117 \$	(1,617)	
	PUBLIC TOILETS	C1110001	Colebrook - Pewer Connection & Lichfing		5000 \$		00.5	
			Campania - Urinal / Plumbing / Externet Shower Head	\$	4,000 \$	• • • •	4,000	
				402	9,000 \$	49	9,000	
	SIGNAGE	C113001	Municipel Boundary (Brighton Bypass)	69	2,500 \$	2,667 \$	(157)	
				49	2,500 \$	2,657 \$	(157)	
	RESIDENTIAL	C201001	Kandara Court Subdivision	\$	s	\$ 008	(808)	
				\$	м 1	800 \$	(800)	
	MILL OPERATIONS		Visition Centre - Appliances	*	\$	426 \$	(428)	
				49	\$ 5	426 \$	(426)	
	HERITAGE	C3010002	Cellington Mit (Master Precinct Plan)	\$	Z0'000 \$	1,280 \$	18,740	
		C3010008	Southern Midlands Probation Station Commisserial (79 High Stroot)	ه ه	\$ 200 \$	6,170 \$ 3,423 \$	(8,170) Grant Funded 86,077	nt Funded
		03010009	Oatlands Gaol - Minor Capital Works Kempton Watch House (Ffout)	00 60	7,000 S 7,500 S	67 69 1	2,500	
				49	124,000 \$	10,853 \$	113,147	
LANDSCAPES	NATURAL	C3020004	Lake Duiverton - Improvements Chauncy Vale - Day Dawn Cottage (Toilet Upgnede)	10 69	5,000 \$	6,232 \$ - \$	(c.232) 5,000	
				49	5,000 \$	6,232 \$	(1,232)	

SOUTHERN MIDLANDS COUNCIL CAPITAL EXPENDITURE PROGRAM 2014-15

	15		
SOUTHERN MIDLANDS COUNCIL	CAPITAL EXPENDITURE PROGRAM 2014-18	AS AT 30 NOVEMBER 2014	

			BUDGET		EXPENDITURE	VARIANCE	COMMENTS
REGULATORY	C3040001 C3040001 C3040001 C3040001	Kampion Council Chambert - Building & Office Improvements Kemption Council Chambers - Office Equipment Kemption Council Chambers - Carpet & Flooring Kampton Council Chambers - External Repainting		8.854 \$ 3,000 \$ 5,000 \$ 7,500 \$ 24,464 \$	2,700 \$	8,854 3,000 2,300 7,500 21,754	
RECREATION	C4070001 C4070001 C4070005 C4070005 C4070005 C4070005 C4070028 C40700028 C4070005 C407005 C407005 C407005 C4070005 C4070005 C4070005 C4070005 C4070005 C4070005 C4070005 C4070005 C4070005 C4070005 C4070005 C407005 C4070005 C407005 C4070005 C4070005 C4070005 C40705 C407005 C407005 C407005 C407005 C407005 C407005 C407005 C407005 C405 C40705 C407005 C407005 C407005 C4	Paratish Recreation Chrund - Chandeland Cerritish Recreation Chrund - Chandeland Cerritish Recreation Chrund - Chandeland Cerritish Recreation Chrund - Chandeland Correnting Recreation Council Mangalore Hall, Kitchen Annehites Rangolore Hall, Kitchen Annehites Campani Hall - Internal Painting Compani Hall - Internal Painting Composite Hall - Kitchen Annehites Campani Hall - Internal Painting Composite Hall - Kitchen Annehites Campani Hall - Internal Painting Composite Hall - Kitchen Annehites Campani Hall - Internal Painting Collectork Recreation Ground (Amerites) Lyndon Road - BIO Sheller Tatorian Road - BIO Sheller Alexander Criste Park - BIO Sheller Alexander Recreation Ground Flood Lights Campavia Recreation Ground Flood Lights Companie Recreation Ground Flood Lights M Pleasant Floor Covernoga	មសមសទទេសទេស សសសនេសទេសទេស	10,000 4 5,000 4 6,000 5 (4,446) 5 (4,466) 5 (4,466) 5 (13,22014 5 5 5 5 5 5 5 5 5 5 5 5 5 5 5 5 5 5 5	0,0,000 5,000 5,000 6,476 1,475 6,478 7,5,00 10,000 10,000 10,000 10,000 10,000 10,000 10,000 10,000 10,000 10,000 10,000 10,000 5,000 5,000 5,000 5,000	
SAFETY		Road Accident Rescue Unit		3,000 \$ 3,000 \$	• •	3,000	
ADMINISTRATION	C6020007 C6020007 C6020007 C6020007 C6020007 C6020007 C6020007	Computer System (Hardwater / Schware) Council Chambers - Damp Issues & Romemasomy Council Chambers - Connete Batter (Envesourt) Council Chambers - Building Improvements Town Hall (Chambel) - incls. Office EquipFurniture Council (Netebookari Tablets) Photo References	19 19 19 19 19 19 19 19 19 19 19 19 19 1	35,000 \$ 15,000 \$ 7,600 \$ 8,000 \$ 6,000 \$ 6,000 \$	20 20 20 20 20 20 20 20 20 20 20 20 20 2	(24,783) 15,000 7,400 7,400 3,211 6,000 1,500	
WORKS	C8990002	Kemplan Depat - Furnshings Kemplan Depat - Rewring Depat Relocation Depat Relocation Radio State Purchases	ා පා පා පා ප	5,000 \$ 5,000 \$ 5,000 \$ 5,000 \$ 5,000 \$ 5,000 \$	9 9	5,000 5,000 5,000	
		Plant Replacement Program Refer vegetate Schodule (Net Changeover) Light Verkides (Trade Allowance - \$240K) Weter Tarks Replacement (Trudk)	• • • • • • •		170,477 \$ 31,340 \$	2,000 47,443 136,660 36,000	
		GRAND TOTALS	\$ 41.7	533,820 \$ 4,768,758 \$	271,707 \$	262,113 3,751,579	

SC SUMMARY OF RATES	OUTHERN MIDL AND CHARGES			ND COLLECTE	Đ	
	_	-	cial Year			Financial Year
	5th De	cem	ber 2014	5	ith D	ecember 2013
Arrears brought forward as at July 1		\$	431,103.63		\$	352,040.89
ADD current rates and charges levied		\$	4,326,873.65		\$	4,138,844.33
ADD current interest and penalty		\$	21,416.81		\$	27,055.46
TOTAL rates and charges demanded	100.00%	\$	4,779,394.09	100.00%	\$	4,517,940.68
LESS rates and charges collected	54.87%	\$	2,622,361.17	53.68%		2,425,422.67
LESS pensioner remissions	4.52%	\$	216,029.76	4.55%	-	205,654.58
LESS other remissions and refunds LESS discounts	-0.13% 0.45%	-\$ \$	6,191.21 21,628.61	-0.11% 0.39%	-\$ \$	4,760.72 17,747.50
TOTAL rates and charges collected and remitted	59.71%	\$	2,853,828.33	58.52%	\$	2,644,064.03
UNPAID RATES AND CHARGES	40.29%	\$	1,925,565.76	41.48%	\$	1,873,876.65

	ಷ ರೈ ತಾ	INFLOWS (OUTFLOWS) (July 2014)	INFLOWS (OUTFLOWS) (August 2014)	INFLOWS (OUTFLOWS) (September 2014)	INFLOWS (OUTFLOWS) (October 2014)	INFLOWS (OUTFLOWS) (November 2014)	INFLOWS (OUTFLOWS) (Year to 1bre)
Cash flows from operating activities Psyments							
Employee costs	3	286,297.46	268,596.25	1	- 239,132.31	- 400,241.97	. 1,464,399,90
Matenals and contracts Interest	÷,	521,480,45	306,375,10	- 373,753.54	428,830.09	- 164,442.42	1,794,881.60
Other	ii.	16,354.26	20,038.62	- 35,060.86	- 83,428,98	23.015.57	9,074.64
a contrato	.	824,505.72	\$95,009.97	- 678,946.31	- 751,391.38	- 596,401.05	3,446,254,43
Rates		96 394 89	8C 273 78	1 603 170 04		an and black	
User charges		66,467.29	57,926,84	74.787.66	45 762 56	81.003,676 05.902.8	17.527,617,2 33 cT9 TCF
Interest received		17,918.73	10,122.94	20,688.05	18,022.03	16,523.83	83,275.58
Other revenue grants		5.30	812,046.89		3,490.91		815,537.80
Other	i.	68,007.19	30,214,61	49.892.91	- 76.718.11	145 646 65	21 000 E
		112,773.72	1.037.584.56	1 838 548 56	415 500 81	610 013 06	1 1020 1 102 1 1 1 2 1 1 1 2 1 2 1 2 1 2
Net cash from operating activities	,	711,732.00	442,574.59	1,159,602.25	335,791,57	22,532,91	577,186.18
Cash flows from investing activities							
Payments for property, plant & equipment	,	- 16'78'.91	80,497.25	- 124,934.81	- 222,026.69	- 60,040.85 -	546,287.51
Proceeds from sale of property, plant & equipment			10.007.51	26 262 61	07 070 LQ		
Proceeds from Capital grants Proceeds from Investments Permant for Investments		а 12			CD: CD0 ¹ 10	810,415.98	-
regiment of investing activities		58,787.91 -	65,776.34	- 111,298.45	190,163.06	750,375.13 -	486,066.61
Cash flows from financing activities							
Repayment of borrowings Proceeds from borrowings		4,262.22				- 10,723.83 -	14,986.05
Net cash from (used in) financing activities		4,262.22		8		- 10,723.83 -	14,986.05
Net increase/(decrease) in cash held	,	774,782.13	376,798.25	1,048,303,80	- 525,954,63	762,184.21	886,549.50
Cash at beginning of reporting year		7,992,781.80	7,217,999.67	7,594,797.92	8,643,101.72	8,117,147.09	7,992,781.80
Cash at end of reporting year		7.217.999.67	7 594 707 02	8 643 101 72	8 117 147 AD	00 100 000 0	0.000 0.000

19. INFORMATION BULLETINS

Refer enclosed Bulletin dated 9th December 2014.

Information Bulletin dated 3rd December 2014 circulated since previous meeting.

RECOMMENDATION

THAT the Information Bulletins dated 3rd December 2014 and 9th December 2014 be received and the contents noted.

C/14/12/099/19919 DECISION

Moved by Clr A O Green, seconded by Clr B Campbell

THAT the Information Bulletins dated 3^{rd} December 2014 and 9^{th} December 2014 be received and the contents noted. CARRIED

Vote ForCouncillorVote Against $\sqrt{}$ Mayor A E Bisdee OAM $\sqrt{}$ Clr A R Bantick $\sqrt{}$ Clr E Batt $\sqrt{}$ Clr B Campbell $\sqrt{}$ Clr D F Fish $\sqrt{}$ Clr A O Green

20. MUNICIPAL SEAL

Nil.

21. CONSIDERATION OF SUPPLEMENTARY ITEMS TO THE AGENDA

Council to address urgent business items previously accepted onto the agenda.

21.1 TASMANIAN PLANNING COMMISSION (DEPARTMENT OF JUSTICE) – RESPONSE TO APPLICATION SUBMITTED UNDER *RIGHT TO INFORMATION ACT 2009*

Councillors were provided with copies of:

- a) the original application submitted under the *Right to Information Act 2009*;
- b) the decision made by the Department of Justice (Tasmanian Planning Commission); and
- c) other related correspondence and advice.

C/14/12/100/19920 DECISION

Moved by Clr A O Green, seconded by Clr D F Fish

THAT:

- a) Council apply to the Secretary of the Department of Justice for a review of the decision made by the delegated officer of the Department of Justice (Tasmanian Planning Commission); and
- b) The General Manager investigate the process, and estimated cost, of initiating a judicial review of the decision made by the Tasmanian Planning Commission in relation to the amendments to the Southern Midlands Planning Scheme.

CARRIED

Vote For	Councillor	Vote Against
\checkmark	Mayor A E Bisdee OAM	
\checkmark	Clr A R Bantick	
	Clr E Batt	
\checkmark	Clr B Campbell	
	Clr D F Fish	
	Clr A O Green	

21.2 LOCAL GOVERNMENT ASSOCIATION OF TASMANIA – ELECTED MEMBERS PROFESSIONAL DEVELOPMENT WEEKEND.

Details of an upcoming 'Elected Members Professional Development Weekend' program, being undertaken by the Local Government Association of Tasmania, were circulated at the meeting. The program will be conducted on 28^{th} February 2015 – 1^{st} March 2015.

Cost of the full 2 day program (including Dinner) is \$420 per person.

<u>RESOLVED THAT</u> the information be received and Councillors to notify if wishing to attend.

C/14/12/101/19921 DECISION

Moved by Clr A O Green, seconded by Clr B Campbell

THAT the meeting be adjourned at 12.21 p.m. (awaiting arrival of the Manager – Works & Technical Services – John Lyall and/or the General Manager Transport Infrastructure – Shane Gregory).

CARRIED

Vote For	Councillor	Vote Against
\checkmark	Mayor A E Bisdee OAM	
\checkmark	Clr A R Bantick	
\checkmark	Clr E Batt	
	Clr B Campbell	
\checkmark	Clr D F Fish	
\checkmark	Clr A O Green	

C/14/12/101/19922 DECISION

Moved by Clr A O Green, seconded by Clr A R Bantick

THAT the meeting reconvene at 12.30 p.m. **CARRIED**

Vote For	Councillor	Vote Against
\checkmark	Mayor A E Bisdee OAM	
\checkmark	Clr A R Bantick	
\checkmark	Clr E Batt	
	Clr B Campbell	
\checkmark	Clr D F Fish	
\checkmark	Clr A O Green	

13.12 OFFICER REPORTS – WORKS & TECHNICAL SERVICES (ENGINEERING)

13.12.1	Manager - Works & Technical Services Report	
File Ref:	3/075	
AUTHOR DATE	MANAGER – WORKS & SERVICES (J LYALL) 9 TH DECEMBER 2014	

ROADS PROGRAM

Maintenance Grading is being undertaken on Buckland Road and New Country Marsh Road.

An advertisement calling tenders for Council's road reseal and road reconstruction program was placed in the Mercury Newspaper on 6th and 10th December 2014. Tenders close late December and a report will be submitted to the January meeting following assessment.

BRIDGE PROGRAM

Brown Mountain Road Bridge – the new bridge will be open to traffic on 9th December 2014. The bypass will then be dismantled and property fencing undertaken.

WASTE MANAGEMENT PROGRAM

No operational issues.

TOWN FACILITIES PROGRAM

Street sweeping has been undertaken in all Township areas where there is kerb and gutter, including intersections.

The following Works and Technical Services issues were raised for discussion:

- Fire abatement activities general notices sent to some property owners
- Mangalore Recreation Ground requires slashing
- Campania Bush Reserve unsafe trees have been fallen and are to be removed from the reserve
- De Camera Road, Bagdad appreciation from property owner for roadside slashing additional grass cutting (minimal) required
- Campania Recreation Ground poplar tree stumps to be removed when contractor commences on site for subdivision works
- Gravel roads resurfacing climatic conditions impact on performance of gravel materials

- Dowds Road tree trimming required (low hanging branches) stock trucks
- Damaged Sign junction of Cliftonvale Road / Midland Highway (Council sign) to be assessed

RECOMMENDATION

THAT the information be received.

C/14/12/103/19923 DECISION

Moved by Clr A O Green, seconded by Clr B Campbell

THAT the information be received. **CARRIED**

Vote For	Councillor	Vote Against
\checkmark	Mayor A E Bisdee OAM	
	Clr A R Bantick	
\checkmark	Clr E Batt	
\checkmark	Clr B Campbell	
\checkmark	Clr D F Fish	
V	Clr A O Green	

Council Address

Mr Shane Gregory (General Manager Transport Infrastructure Department of State Growth) attended the meeting at 1.05 p.m.

In general terms, Mr Gregory discussed the proposed works currently being undertaken (and scheduled) on the Midland Highway within the Southern Midlands area. He indicated that a total of \$500 million would be expended over the next ten-year period, with the main focus being the installation of a centre wire barrier, and the construction of additional passing lanes (as required).

The address concluded at 1.35 p.m.

23. CLOSURE 1.40 P.M.